



Draft

Impervious Cover Reduction Action Plan for Highland Park Borough, Middlesex County, New Jersey

Prepared for Highland Park Borough by the Rutgers Cooperative Extension Water Resources Program

September 22, 2015



Introduction

Located in Middlesex County in central New Jersey, Highland Park Borough covers approximately 1.8 square miles. Figures 1 and 2 illustrate that Highland Park Borough is dominated by urban land uses. A total of 77.1% of the municipality's land use is classified as urban. Of the urban land in Highland Park Borough, high density residential is the dominant land use (Figure 3).

The New Jersey Department of Environmental Protection's (NJDEP) 2007 land use/land cover geographical information system (GIS) data layer categorizes Highland Park Borough into many unique land use areas, assigning a percent impervious cover for each delineated area. These impervious cover values were used to estimate the impervious coverage for Highland Park Borough. Based upon the 2007 NJDEP land use/land cover data, approximately 36.9% of Highland Park Borough has impervious cover. This level of impervious cover suggests that the streams in Highland Park Borough are likely non-supporting streams.

Methodology

Highland Park Borough contains portions of one subwatersheds (Figure 4). For this impervious cover reduction action plan, projects have been identified in each of these watersheds. Initially, aerial imagery was used to identify potential project sites that contain extensive impervious cover. Field visits were then conducted at each of these potential project sites to determine if a viable option exists to reduce impervious cover or to disconnect impervious surfaces from draining directly to the local waterway or storm sewer system. During the site visit, appropriate green infrastructure practices for the site were determined. Sites that already had stormwater management practices in place were not considered.

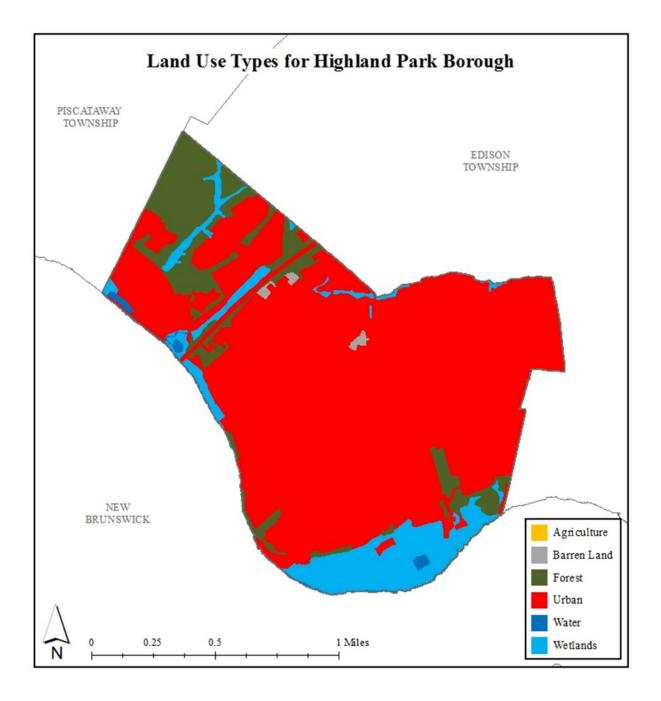


Figure 1: Map illustrating the land use in Highland Park Borough

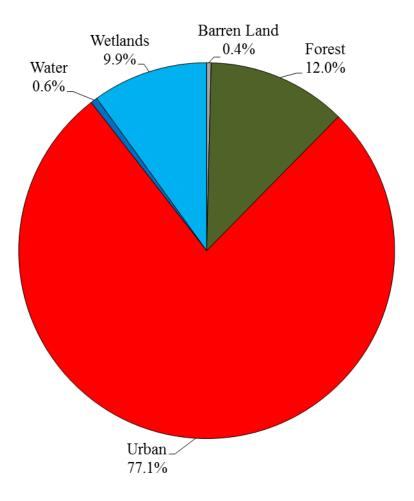


Figure 2: Pie chart illustrating the land use in Highland Park Borough

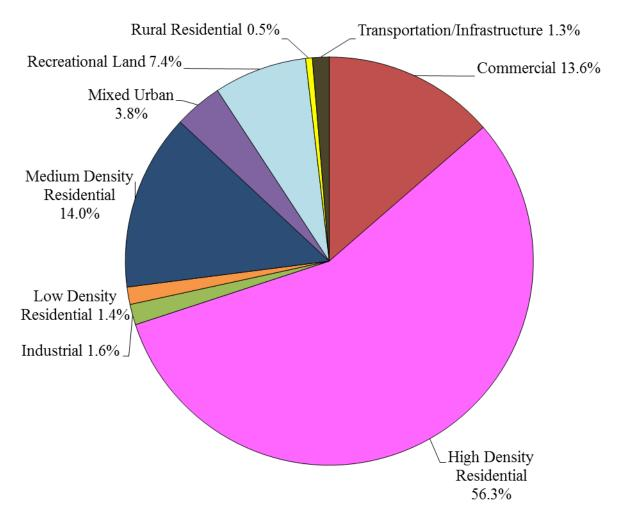


Figure 3: Pie chart illustrating the various types of urban land use in Highland Park Borough

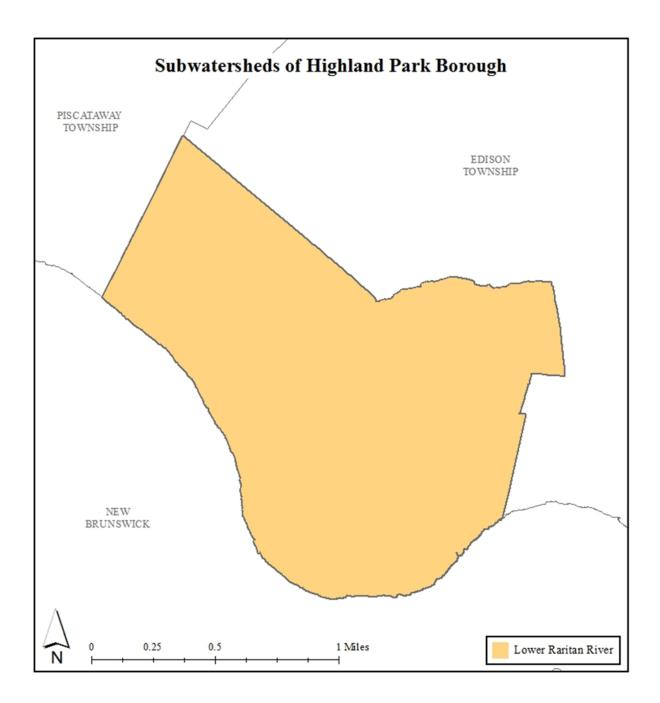


Figure 4: Map of the subwatersheds in Highland Park Borough

For each potential project site, specific aerial loading coefficients for commercial land use were used to determine the annual runoff loads for total phosphorus (TP), total nitrogen (TN), and total suspended solids (TSS) from impervious surfaces (Table 1). These are the same aerial loading coefficients that NJDEP uses in developing total maximum daily loads (TMDLs) for impaired waterways of the state. The percentage of impervious cover for each site was extracted from the 2007 NJDEP land use/land cover database. For impervious areas, runoff volumes were determined for the water quality design storm (1.25 inches of rain over two-hours) and for the annual rainfall total of 44 inches.

Preliminary soil assessments were conducted for each potential project site identified in Highland Park Borough using the United States Department of Agriculture Natural Resources Conservation Service Web Soil Survey, which utilizes regional and statewide soil data to predict soil types in an area. Several key soil parameters were examined (e.g., natural drainage class, saturated hydraulic conductivity of the most limiting soil layer (K_{sat}), depth to water table, and hydrologic soil group) to evaluate the suitability of each site's soil for green infrastructure practices. In cases where multiple soil types were encountered, the key soil parameters were examined for each soil type expected at a site.

For each potential project site, drainage areas were determined for each of the green infrastructure practices proposed at the site. These green infrastructure practices were designed to manage the 2-year design storm, enabling these practices to capture 95% of the annual rainfall. Runoff volumes were calculated for each proposed green infrastructure practice. The reduction in TSS loading was calculated for each drainage area for each proposed green infrastructure practice using the aerial loading coefficients in Table 1. The maximum volume reduction in stormwater runoff for each green infrastructure practice for a storm was determined by calculating the volume of runoff captured from the 2-year design storm. For each green infrastructure practice, peak discharge reduction potential was determined through hydrologic modeling in HydroCAD. For each green infrastructure practice, a cost estimate is provided. These costs are based upon the square footage of the green infrastructure practice and the real cost of green infrastructure practice implementation in New Jersey.

Land Cover	TP load (lbs/acre/yr)	TN load (lbs/acre/yr)	TSS load (lbs/acre/yr)
High, Medium Density Residential	1.4	15	140
Low Density, Rural Residential	0.6	5	100
Commercial	2.1	22	200
Industrial	1.5	16	200
Urban, Mixed Urban, Other Urban	1.0	10	120
Agriculture	1.3	10	300
Forest, Water, Wetlands	0.1	3	40
Barrenland/Transitional Area	0.5	5	60

Table 1: Aerial Loading Coefficients¹

¹ New Jersey Department of Environmental Protection (NJDEP), Stormwater Best Management Practice Manual, 2004.

Green Infrastructure Practices

Green infrastructure is an approach to stormwater management that is cost-effective, sustainable, and environmentally friendly. Green infrastructure projects capture, filter, absorb, and reuse stormwater to maintain or mimic natural systems and to treat runoff as a resource. As a general principal, green infrastructure practices use soil and vegetation to recycle stormwater runoff through infiltration and evapotranspiration. When used as components of a stormwater management system, green infrastructure practices such as bioretention, green roofs, porous pavement, rain gardens, and vegetated swales can produce a variety of environmental benefits. In addition to effectively retaining and infiltrating rainfall, these practices can simultaneously help filter air pollutants, reduce energy demands, mitigate urban heat islands, and sequester carbon while also providing communities with aesthetic and natural resource benefits². A wide range of green infrastructure practices have been evaluated for the potential project sites in Highland Park Borough. Each practice is discussed below.

Disconnected downspouts

This is often referred to as simple disconnection. A downspout is simply disconnected, prevented from draining directly to the roadway or storm sewer system, and directed to discharge water to a pervious area (i.e., lawn).



Pervious pavements

There are several types of permeable pavement systems including porous asphalt, pervious concrete, permeable pavers, and grass pavers. These surfaces are hard and support vehicle traffic but also allow water to infiltrate through the surface. They have an underlying stone layer to store stormwater runoff and allow it to slowly seep into the ground.



² United States Environmental Protection Agency (USEPA), 2013. Watershed Assessment, Tracking, and Environmental Results, New Jersey Water Quality Assessment Report. <u>http://ofmpub.epa.gov/waters10/attains_state.control?p_state=NJ</u>

Bioretention systems/rain gardens

These are landscaped features that are designed to capture, treat, and infiltrate stormwater runoff. These systems can easily be incorporated into existing landscapes, improving aesthetics and creating a wildlife habitat while managing stormwater runoff. Bioretention systems also can be used in soils that do not quickly infiltrate by incorporating an underdrain into the system.



Downspout planter boxes

These are wooden boxes with plants installed at the base of a downspout that provide an opportunity to beneficially reuse rooftop runoff.



Rainwater harvesting systems (cistern or rain barrel)

These systems capture rainwater, mainly from rooftops, in cisterns or rain barrels. The water can then be used for watering gardens, washing vehicles, or for other non-potable uses.



Bioswale

Bioswales are landscape features that convey stormwater from one location to another while removing pollutants and providing water an opportunity to infiltrate.



Stormwater planters

Stormwater planters are vegetated structures that are built into the sidewalk to intercept stormwater runoff from the roadway or sidewalk. Many of these planters are designed to allow the water to infiltrate into the ground while others are designed simply to filter the water and convey it back into the stormwater sewer system.



Tree filter boxes

These are pre-manufactured concrete boxes that contain a special soil mix and are planted with a tree or shrub. They filter stormwater runoff but provide little storage capacity. They are typically designed to quickly filter stormwater and then discharge it to the local sewer system.



Potential Project Sites

Attachment 1 contains information on potential project sites where green infrastructure practices could be installed. The recommended green infrastructure practice and the drainage area that the green infrastructure practice can treat are identified for each potential project site. For each practice, the recharge potential, TSS removal potential, maximum volume reduction potential per storm, and the peak reduction potential are provided. This information is also provided so that proposed development projects that cannot satisfy the New Jersey stormwater management requirements for major development can use one of the identified projects to offset a stormwater management deficit. ³

³ New Jersey Administrative Code, N.J.A.C. 7:8, Stormwater Management, Statutory Authority: N.J.S.A. 12:5-3, 13:1D-1 et seq., 13:9A-1 et seq., 13:19-1 et seq., 40:55D-93 to 99, 58:4-1 et seq., 58:10A-1 et seq., 58:11A-1 et seq. and 58:16A-50 et seq., *Date last amended: April 19, 2010.*

Conclusion

This impervious cover reduction action plan is meant to provide the municipality with a blueprint for implementing green infrastructure practices that will reduce the impact of stormwater runoff from impervious surfaces. These projects can be implemented by a wide variety of people such as boy scouts, girl scouts, school groups, faith-based groups, social groups, watershed groups, and other community groups.

Additionally, development projects that are in need of providing off-site compensation for stormwater impacts can use the projects in this plan as a starting point. The municipality can quickly convert this impervious cover reduction action plan into a stormwater mitigation plan and incorporate it into the municipal stormwater control ordinance.

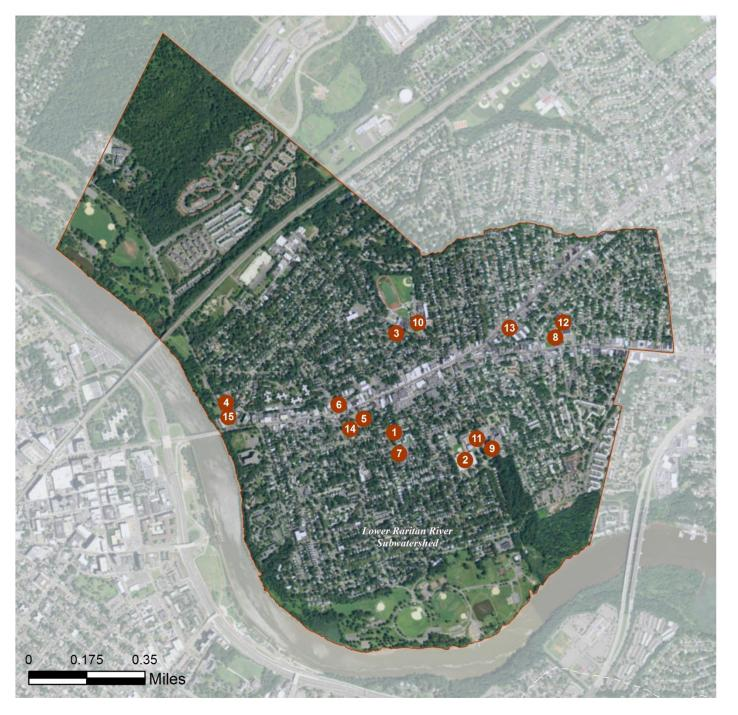
a. Overview Map of the Project



HIGHLAND PARK: CLIMATE RESILIENT GREEN INFRASTRUCTURE FOR THE RARITAN BASIN

b. Green Infrastructure Sites

HIGHLAND PARK: GREEN INFRASTRUCTURE SITES



SITES WITHIN THE LOWER RARITAN RIVER SUBWATERSHED:

- 1. All Saint's Episcopal Church
- 2. Bartle Elementary School
 - Children's House Montessori
- 3. School/Trinity United Methodist Church
- 4. Complex at 31 River Road
- 5. Farmers Market Parking Lot
- 6. First Baptist Church of Highland Park
- 7. Highland Park Conservative Temple
- 8. Highland Park First Aid Squad
- 9. Highland Park Housing Authority
- 10. Highland Park Middle School & High School
- 11. Highland Park Senior Center and Municipal Building
- 12. Irving Primary School
- 13. Noah's Ark Academy
- 14. Reformed Church of Highland Park
- 15. Saint Mary of Zyrovicy Church

c. Proposed Green Infrastructure Concepts

ALL SAINT'S EPISCOPAL CHURCH



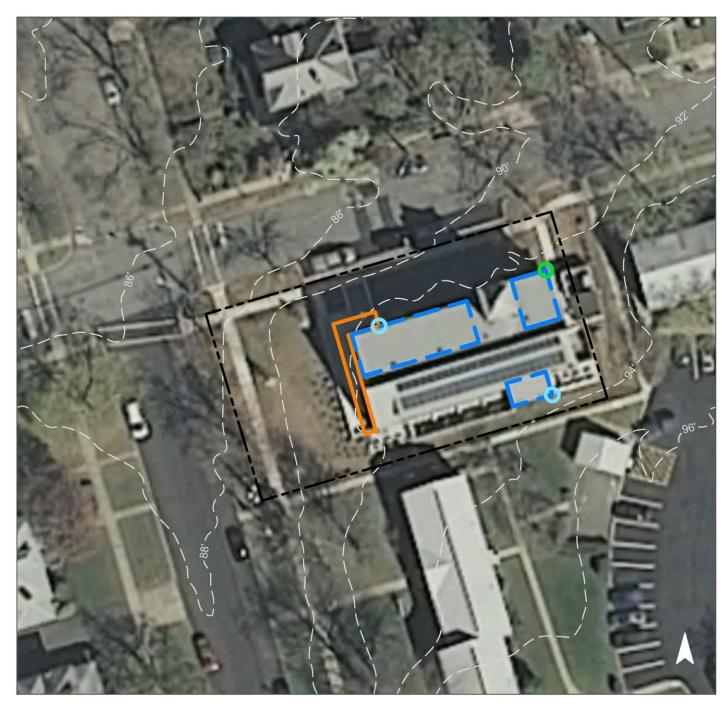
Subwatershed:	Lower Raritan River
Site Area:	12,150 sq. ft.
Address:	Third Avenue & Magnolia Street Highland Park, NJ 08904
Block and Lot:	Block 32, Lot 1



Rainwater harvesting systems can be installed at two downspouts to capture roof runoff to be reused. The entrance ramp can be converted into porous pavement in the future. A preliminary soil assessment suggests that the soils have suitable drainage characteristics for green infrastructure.

Impervio	ous Cover		ting Loads f vious Cover	Runoff Volume from Impervious ("over (VIgal)		
%	sq. ft.	ТР	TN	TSS	For the 1.25" Water Quality Storm	For an Annual Rainfall of 44''
55	6,683	0.3	3.4	30.7	0.005	0.18

Recommended Green Infrastructure Practices	Recharge Potential (Mgal/yr)	TSS Removal Potential (lbs/yr)	Maximum Volume Reduction Potential (gal/storm)	Peak Discharge Reduction Potential (cu. ft./second)	Estimated Size (sq. ft.)	Estimated Cost
Pervious pavements	0.008	1	576	0.02	305	\$7,625
Rainwater harvesting systems	0.013	2	1,000	0.08	1,000 (gal)	\$2,000





All Saint's Episcopal Church

- disconnected downspouts
- pervious pavements
- rainwater harvesting
- **C** drainage areas
- [] property line
 - 2012 Aerial: NJOIT, OGIS



BARTLE ELEMENTARY SCHOOL



Subwatershed:	Lower Raritan River
Site Area:	179,033 sq. ft.
Address:	435 Mansfield Street Highland Park, NJ 08904
Block and Lot:	Block 38, Lot 38



Several bioretention systems can be installed to capture, treat, and infiltrate runoff. The walkway on the southern side can be replaced with porous pavement to infiltrate runoff. A preliminary soil assessment suggests that the soils have suitable drainage characteristics for green infrastructure.

Impervio	ous Cover	Existing Loads from Impervious Cover (lbs/yr)			Runoff Volume from Impervious Cover (Mgal)		
%	sq. ft.	ТР	TN	TSS	For the 1.25" Water Quality Storm	For an Annual Rainfall of 44''	
78	140,296	6.8	70.9	644.1	0.109	3.85	

Recommended Green Infrastructure Practices	Recharge Potential (Mgal/yr)	TSS Removal Potential (lbs/yr)	Maximum Volume Reduction Potential (gal/storm)	Peak Discharge Reduction Potential (cu. ft./second)	Estimated Size (sq. ft.)	Estimated Cost
Bioretention systems	.893	149	65,525	2.46the	9,600	\$48,000
Pervious pavements	.065	11	4,780	0.18	500	\$12,500
Rainwater harvesting systems	.048	8	3,500	0.13	3,500 (gal)	\$7,000





Bartle Elementary School

- pervious pavements
- bioretention / rain gardens
- rainwater harvesting
- **drainage areas**
- [] property line
- 2012 Aerial: NJOIT, OGIS



CHILDREN'S HOUSE MONTESSORI SCHOOL / TRINITY UNITED METHODIST CHURCH



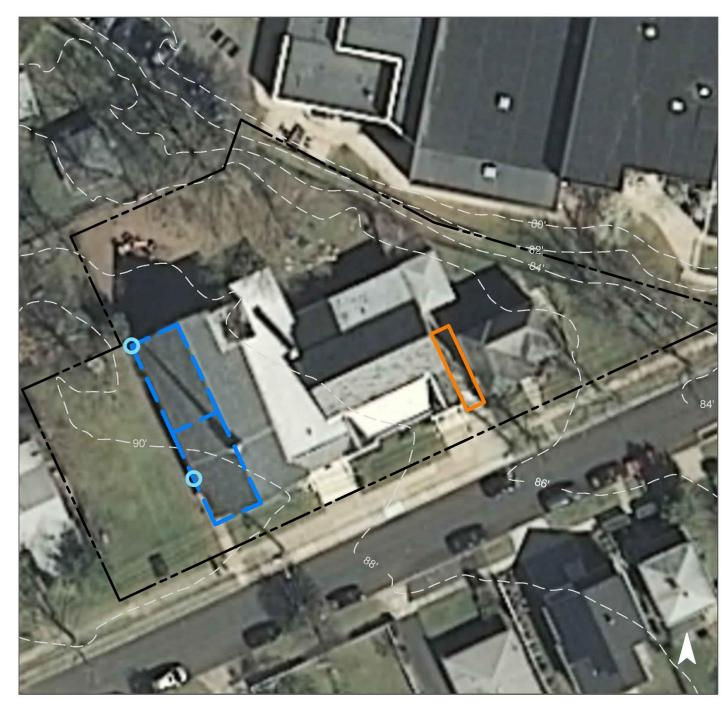
Subwatershed:	Lower Raritan River
Site Area:	27,187 sq. ft.
Address:	417 Montgomery Street Highland Park, NJ 08904
Block and Lot:	Block 145, Lot 10



Two downspouts on the western side of the building can be disconnected into rainwater harvesting systems. The driveway on the eastern side of the building can be repaved with porous asphalt in order to infiltrate roof runoff. A preliminary soil assessment suggests that soils have suitable drainage characteristics for green infrastructure.

Impervio	ous Cover		ting Loads f vious Cover		Runoff Volume from Impervious Cover (Mgal)		
%	sq. ft.	ТР	TN	TSS	For the 1.25" Water Quality Storm	For an Annual Rainfall of 44''	
45	12,234	0.6	6.2	56.2	0.010	0.34	

Recommended Green Infrastructure Practices	Recharge Potential (Mgal/yr)	TSS Removal Potential (lbs/yr)	Maximum Volume Reduction Potential (gal/storm)	Peak Discharge Reduction Potential (cu. ft./second)	Estimated Size (sq. ft.)	Estimated Cost
Pervious pavements	0.007	1	539	0.02	280	\$7,000
Rainwater harvesting systems	0.045	8	1,613	0.12	1,613 (gal)	\$3,226





Children's House Montessori School / Trinity United Methodist Church

- pervious pavements
- rainwater harvesting
- **drainage areas**
- [] property line
- 2012 Aerial: NJOIT, OGIS



COMPLEX AT 31 RIVER ROAD



Subwatershed:	Lower Raritan River
Site Area:	44,266 sq. ft.
Address:	31 River Road Highland Park, NJ 08904
Block and Lot:	Block 183, Lot 24



A portion of the drive lane near the River Road entrance can be replaced with porous pavement to capture stormwater from the parking lot. On the eastern side of the building, a downspout can be disconnected into a rainwater harvesting system. A preliminary soil assessment suggests that the soils have suitable drainage characteristics for green infrastructure.

Impervio	ous Cover	CoverExisting Loads from Impervious Cover (lbs/yr)Runoff Volume from Impervious			npervious Cover (Mgal)	
%	sq. ft.	ТР	TN	TSS	For the 1.25" Water Quality Storm	For an Annual Rainfall of 44''
83	36,767	1.8	18.6	168.8	0.029	1.01

Recommended Green Infrastructure Practices	Recharge Potential (Mgal/yr)	TSS Removal Potential (lbs/yr)	Maximum Volume Reduction Potential (gal/storm)	Peak Discharge Reduction Potential (cu. ft./second)	Estimated Size (sq. ft.)	Estimated Cost
Pervious pavements	0.122	20	18,880	0.71	1,970	\$49,250
Rainwater harvesting systems	0.010	2	374	0.03	374 (gal)	\$748





Complex at 31 River Road

- pervious pavements
 - rainwater harvesting
- **[]** drainage areas
- **[]** property line
- 2012 Aerial: NJOIT, OGIS



FARMERS MARKET PARKING LOT



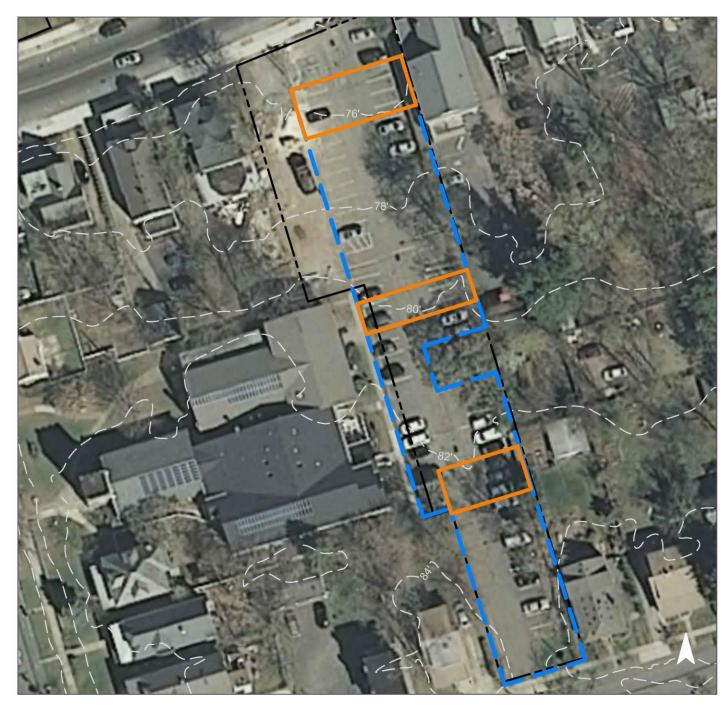
Subwatershed:	Lower Raritan River
Site Area:	31,932 sq. ft.
Address:	19-21 South 2nd Avenue Highland Park, NJ 08904
Block and Lot:	Block 22, Lot 32.01



A portion of the parking lot can be repaved with porous asphalt to manage stormwater. The optimal locations for this porous asphalt would be uphill of three existing catch basins. A preliminary soil assessment suggests that the soils have suitable drainage characteristics for green infrastructure.

Impervio	ous Cover	Existing Loads from Impervious Cover (lbs/yr)			Runoff Volume from Impervious Cover (Mgal)		
%	sq. ft.	ТР	TN	TSS	For the 1.25" Water Quality Storm	For an Annual Rainfall of 44''	
83	26,503	1.3	13.4	121.7	0.021	0.73	

Recommended Green Infrastructure Practices	Recharge Potential (Mgal/yr)	TSS Removal Potential (lbs/yr)	Maximum Volume Reduction Potential (gal/storm)	Peak Discharge Reduction Potential (cu. ft./second)	Estimated Size (sq. ft.)	Estimated Cost
Pervious pavements	0.307	51	47,603	1.79	4,900	\$122,500





Farmers Market Parking Lot

- pervious pavements
- drainage areas
- [] property line
- 2012 Aerial: NJOIT, OGIS



FIRST BAPTIST CHURCH OF HIGHLAND PARK



Subwatershed:	Lower Raritan River
Site Area:	14,098 sq. ft.
Address:	5 North 2nd Ave, Highland Park, NJ 08904
Block and Lot:	Block 162, Lot 25



Stormwater planters can be built alongside the street to infiltrate runoff. Downspouts on the northern side of the building can be disconnected into rainwater harvesting systems. A preliminary soil assessment suggests that the soils have suitable drainage characteristics for green infrastructure.

Impervio	ous Cover	Existing Loads from Impervious Cover (lbs/yr)			Runoff Volume from Impervious Cover (Mgal)		
%	sq. ft.	ТР	TN	TSS	For the 1.25" Water Quality Storm	For an Annual Rainfall of 44''	
85	11,983	0.6	6.1	55.0	0.009	0.33	

Recommended Green Infrastructure Practices	Recharge Potential (Mgal/yr)	TSS Removal Potential (lbs/yr)	Maximum Volume Reduction Potential (gal/storm)	Peak Discharge Reduction Potential (cu. ft./second)	Estimated Size (sq. ft.)	Estimated Cost
Rainwater harvesting systems	0.027	5	982	0.08	982 (gal)	\$1,964
Stormwater planters	0.030	5	2,169	0.08	160	\$16,000





First Baptist Church of HIghland Park

- stormwater planters
- rainwater harvesting
- drainage areas
- [] property line
- 2012 Aerial: NJOIT, OGIS



HIGHLAND PARK CONSERVATIVE TEMPLE



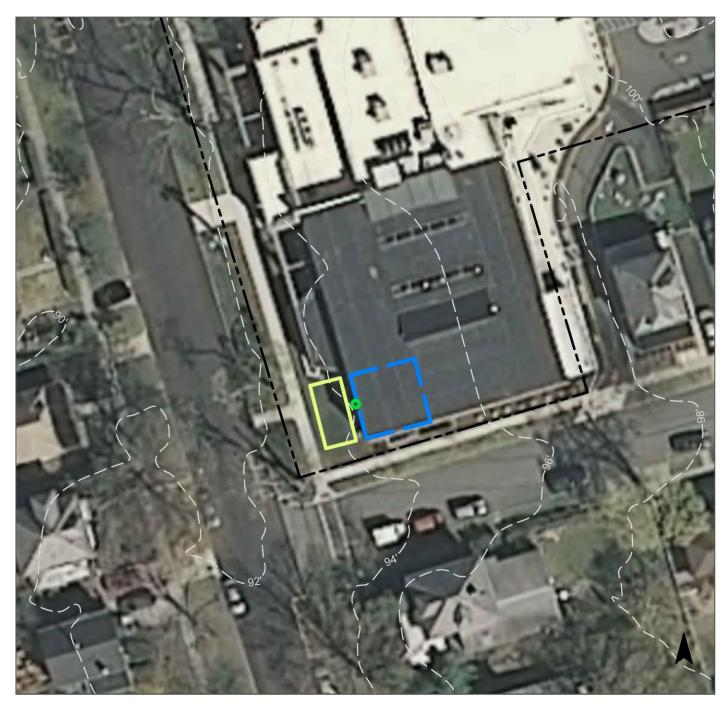
Subwatershed:	Lower Raritan River
Site Area:	43,916 sq. ft.
Address:	201 South 3rd Avenue Highland Park, NJ 08904
Block and Lot:	Block 33, Lot 2



A downspout can be disconnected and directed into a bioretention system near the corner of 3rd Avenue and Summit Place, which will capture, treat and infiltrate roof runoff. A preliminary soil assessment suggests that more soil testing would be required before determining the soil's suitability for green infrastructure.

Impervio	ous Cover	Existing Loads from Impervious Cover (lbs/yr)			Runoff Volume from Impervious Cover (Mgal)		
%	sq. ft.	ТР	TN	TSS	For the 1.25" Water Quality Storm	For an Annual Rainfall of 44''	
75	32,866	1.6	16.6	150.9	0.026	0.90	

Recommended Green Infrastructure Practices	Recharge Potential (Mgal/yr)	TSS Removal Potential (lbs/yr)	Maximum Volume Reduction Potential (gal/storm)	Peak Discharge Reduction Potential (cu. ft./second)	Estimated Size (sq. ft.)	Estimated Cost
Bioretention systems	0.031	5	2,296	0.09	300	\$1,500





Highland Park Conservative Temple

- disconnected downspouts
 - bioretention / rain gardens
- drainage areas
- [] property line
- 2012 Aerial: NJOIT, OGIS



HIGHLAND PARK FIRST AID SQUAD



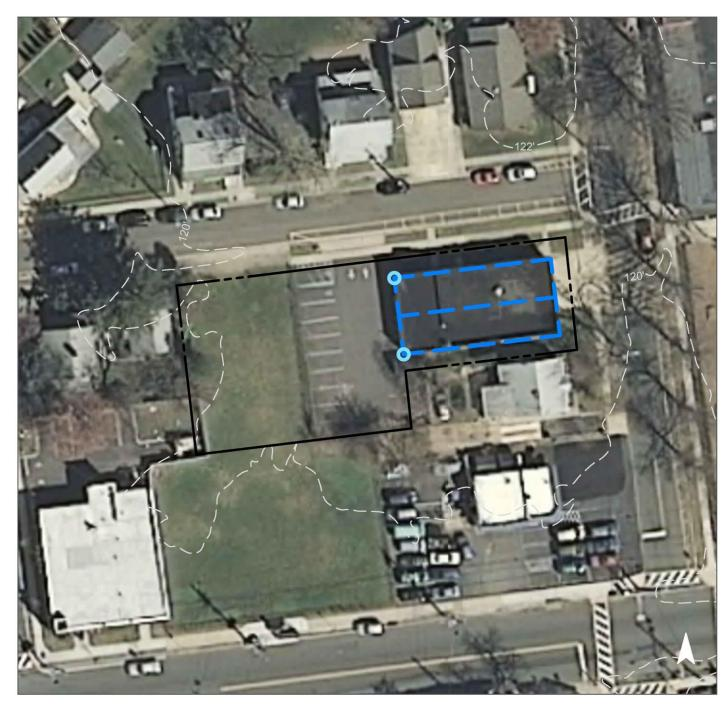
Subwatershed:	Lower Raritan River
Site Area:	15,342 sq. ft.
Address:	128 South 11th Avenue Highland Park, NJ
Block and Lot:	Block 91, Lot 6



Downspouts on the eastern side of the building can be disconnected into cisterns to harvest rainwater to use for washing vehicles. A preliminary soil assessment suggests that more soil testing would be required before determining the soil's suitability for green infrastructure.

Impervio	ous Cover	Existing Loads from Impervious Cover (lbs/yr)			Runoff Volume from Impervious Cover (Mgal)		
%	sq. ft.	ТР	TN	TSS	For the 1.25" Water Quality Storm	For an Annual Rainfall of 44''	
95	14,575	0.7	7.4	66.9	0.011	0.40	

Recommended Green Infrastructure Practices	Recharge Potential (Mgal/yr)	TSS Removal Potential (lbs/yr)	Maximum Volume Reduction Potential (gal/storm)	Peak Discharge Reduction Potential (cu. ft./second)	Estimated Size (sq. ft.)	Estimated Cost
Rainwater harvesting systems	0.040	7	3,067	0.24	3,067 (gal)	\$6,134





Highland Park First Aid Squad

- rainwater harvesting
- **drainage areas**
- [] property line
- 2012 Aerial: NJOIT, OGIS



HIGHLAND PARK HOUSING AUTHORITY



Subwatershed:	Lower Raritan River
Site Area:	57,549 sq. ft.
Address:	242 South 6th Avenue Highland Park, NJ 08904
Block and Lot:	Block 42, Lot 38



Parking spaces next to the building can be repaved with porous asphalt to infiltrate runoff. A preliminary soil assessment suggests that the soils have suitable drainage characteristics for green infrastructure.

Impervio	Impervious CoverExisting Loads from Impervious Cover (lbs/yr)				Runoff Volume from Impervious Cover (Mgal)		
%	sq. ft.	ТР	TN	TSS	For the 1.25" Water Quality Storm	For an Annual Rainfall of 44''	
62	35,486	1.7	17.9	162.9	0.028	0.97	

Recommended Green Infrastructure Practices	Recharge Potential (Mgal/yr)	TSS Removal Potential (lbs/yr)	Maximum Volume Reduction Potential (gal/storm)	Peak Discharge Reduction Potential (cu. ft./second)	Estimated Size (sq. ft.)	Estimated Cost
Pervious pavements	0.065	11	10,076	0.38	1,250	\$31,250





Highland Park Housing Authority

- pervious pavements
- drainage areas
- **[]** property line
 - 2012 Aerial: NJOIT, OGIS



HIGHLAND PARK MIDDLE SCHOOL AND HIGH SCHOOL



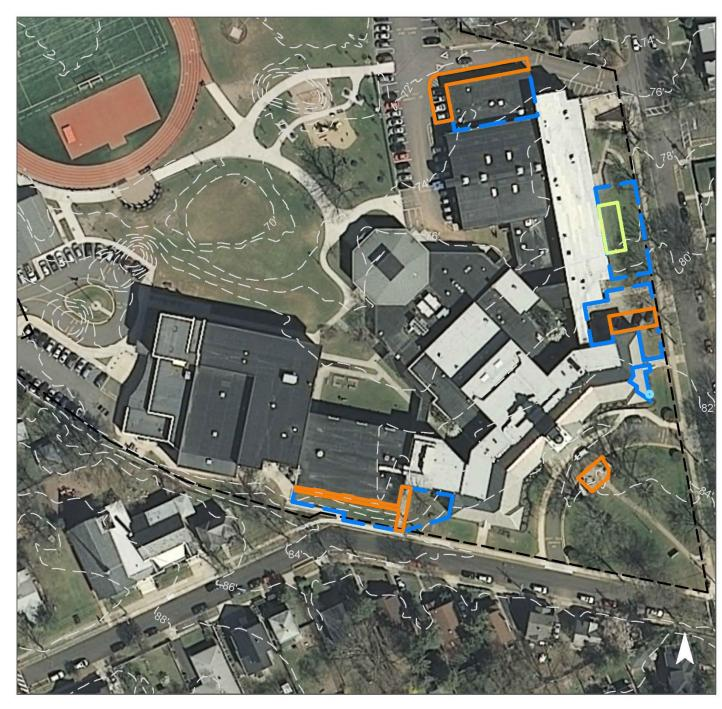
Subwatershed:	Lower Raritan River
Site Area:	652,063 sq. ft.
Address:	102 North 5th Avenue Highland Park, NJ 08904
Block and Lot:	Block 145, Lot 18



Several areas can be converted to porous pavement to infiltrate runoff. Downspouts on the southern end of the building can be disconnected to allow stormwater to infiltrate into an existing turf grass below. Another downspout can be disconnected a cistern to harvest rainwater, and a rain garden on the eastern side of the building can capture, treat, and infiltrate runoff. A preliminary soil assessment suggests that the soils have suitable drainage characteristics for green infrastructure.

Impervio	Impervious CoverExisting Loads from Impervious Cover (lbs/yr)				Runoff Volume from Impervious Cover (Mgal)		
%	sq. ft.	ТР	TN	TSS	For the 1.25" Water Quality Storm	For an Annual Rainfall of 44''	
31	201,606	9.7	101.8	925.6	0.157	5.53	

Recommended Green Infrastructure Practices	Recharge Potential (Mgal/yr)	TSS Removal Potential (lbs/yr)	Maximum Volume Reduction Potential (gal/storm)	Peak Discharge Reduction Potential (cu. ft./second)	Estimated Size (sq. ft.)	Estimated Cost
Bioretention systems	0.104	17	7,645	0.29	1,000	\$5,000
Pervious pavements	0.386	65	28,342	1.07	4,300	\$107,500
Rainwater harvesting systems	0.012	2	421	0.03	421 (gal)	\$842





Highland Park Middle and High School

- pervious pavements
 - bioretention / rain gardens
- rainwater harvesting
- drainage areas
- [] property line
 - 2012 Aerial: NJOIT, OGIS



HIGHLAND PARK SENIOR CENTER AND MUNICIPAL BUILDING



Subwatershed:	Lower Raritan River
Site Area:	64,025 sq. ft.
Address:	220 South 6 th Avenue <i>and</i> 221 South 5 th Avenue Highland Park, NJ 08904
Block and Lot:	Block 42, Lot 6 and 32



Parking spaces and a portion of the sidewalk can be repaved with porous pavements to infiltrate stormwater. A rain garden can also be installed to capture, treat, and infiltrate runoff. A preliminary soil assessment suggests that the soils have suitable drainage characteristics for green infrastructure.

Impervio	ous Cover		ting Loads f		Runoff Volume from Impervious Cover (Mgal)		
%	sq. ft.	ТР	TN	TSS	For the 1.25" Water Quality Storm	For an Annual Rainfall of 44''	
78	49,820	2.4	25.2	228.7	0.039	1.37	

Recommended Green Infrastructure Practices	Recharge Potential (Mgal/yr)	TSS Removal Potential (lbs/yr)	Maximum Volume Reduction Potential (gal/storm)	Peak Discharge Reduction Potential (cu. ft./second)	Estimated Size (sq. ft.)	Estimated Cost
Pervious pavements	0.252	42	18,468	0.69	2,526	\$63,150
Bioretention systems	0.061	10	4,451	0.17	528	\$2,640





Highland Park Senior Center and Municipal Building

- pervious pavements
 - bioretention / rain gardens
- drainage areas
- [] property line

2012 Aerial: NJOIT, OGIS



IRVING PRIMARY SCHOOL



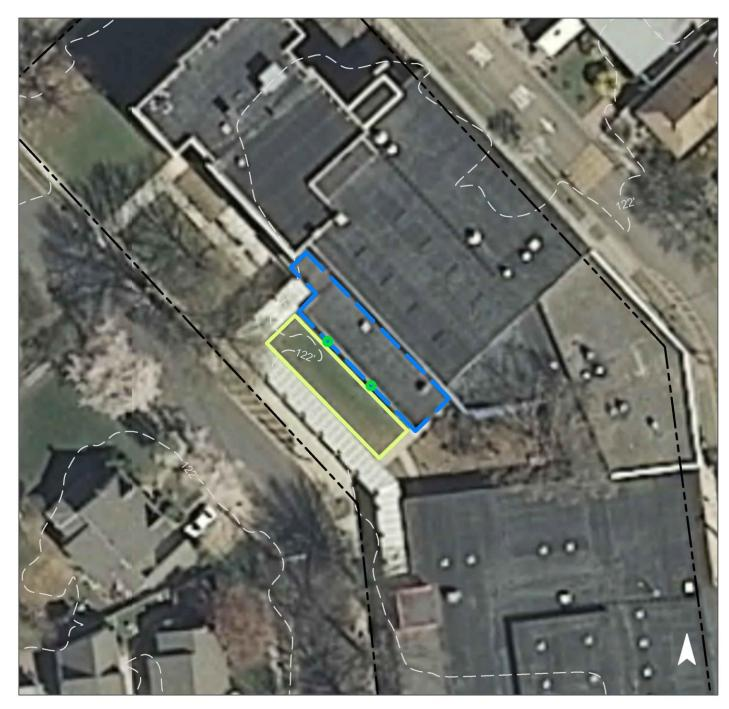
Subwatershed:	Lower Raritan River
Site Area:	91,387 sq. ft.
Address:	121 S 11th Avenue Highland Park, NJ 08904
Block and Lot:	Block 93, Lot 2



A bioretention system can be installed in the turf grass area near the entrance of the building capture, treat, and infiltrate rooftop runoff. The two downspouts in this area can be disconnected to direct stormwater from the building into the bioretention system. A preliminary soil assessment suggests that the soils have suitable drainage characteristics for green infrastructure.

Impervio	Impervious Cover		sting Loads f vious Cover		Runoff Volume from Impervious Cover (Mgal)		
%	sq. ft.	ТР	TN	TSS	For the 1.25'' Water Quality Storm For an Annual Rainfall		
93	85,430	4.1	43.1	392.2	0.067	2.34	

Recommended Green Infrastructure Practices	Recharge Potential (Mgal/yr)	TSS Removal Potential (lbs/yr)	Maximum Volume Reduction Potential (gal/storm)	Peak Discharge Reduction Potential (cu. ft./second)	Estimated Size (sq. ft.)	Estimated Cost
Bioretention systems	0.072	12	5,258	0.20	700	\$3,500





Irving Primary School

- disconnected downspouts
 - bioretention / rain gardens
- drainage areas
- [] property line
 - 2012 Aerial: NJOIT, OGIS

40'

NOAH'S ARK ACADEMY



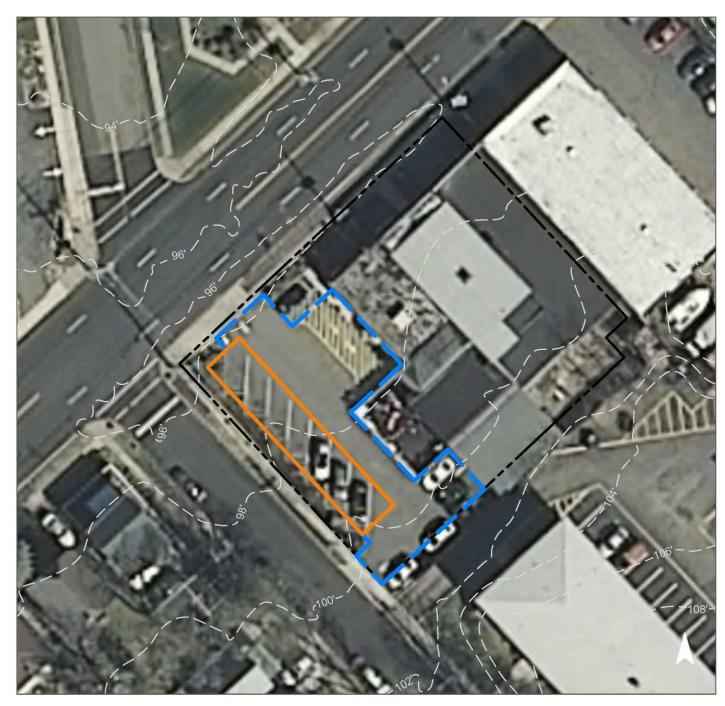
Subwatershed:	Lower Raritan River
Site Area:	18,565 sq. ft.
Address:	900 Raritan Avenue Highland Park, NJ 08904
Block and Lot:	Block 88, Lot 16



Parking spaces can be converted into pervious pavement to infiltrate runoff. A preliminary soil assessment suggests that the soils have suitable drainage characteristics for green infrastructure.

Impervio	Impervious Cover		ting Loads f vious Cover		Runoff Volume from Impervious Cover (Mgal)		
%	sq. ft.	ТР	TN	TSS	For the 1.25'' Water Quality Storm For an Annual Rainfall		
95	17,636	0.9	8.9	81.0	0.014	0.48	

Recommended Green Infrastructure Practices	Recharge Potential (Mgal/yr)	TSS Removal Potential (lbs/yr)	Maximum Volume Reduction Potential (gal/storm)	Peak Discharge Reduction Potential (cu. ft./second)	Estimated Size (sq. ft.)	Estimated Cost
Pervious pavements	0.142	24	10,420	0.39	1,125	\$28,125





Noah's Ark Academy

- pervious pavements
- drainage areas
- **[]** property line
 - 2012 Aerial: NJOIT, OGIS



REFORMED CHURCH OF HIGHLAND PARK



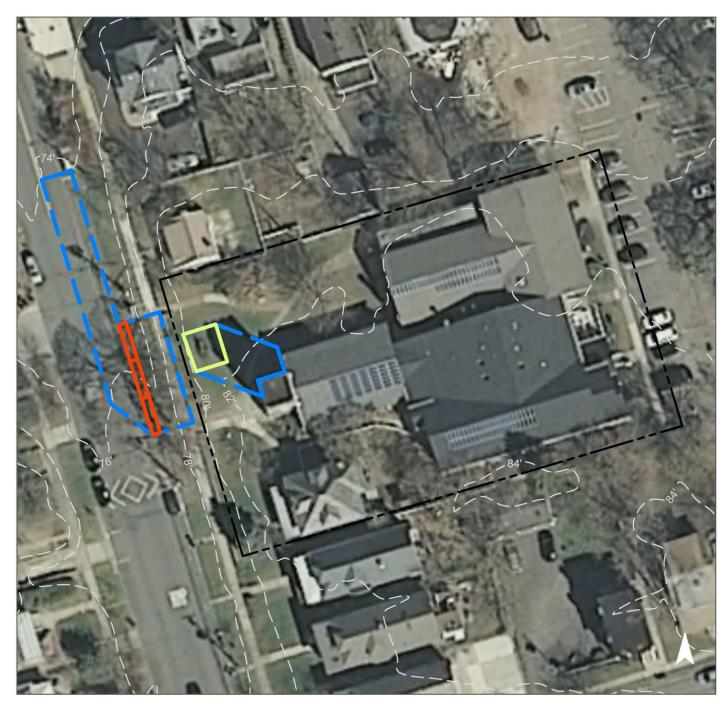
Subwatershed:	Lower Raritan River
Site Area:	35,785 sq. ft.
Address:	19-21 South 2nd Avenue Highland Park, NJ 08904
Block and Lot:	Block 22, Lot 29.01



Stormwater from the property can be managed with a rain garden near the front sign. The sidewalk closest to the street can be replaced with stormwater planters to manage additional stormwater. A preliminary soil assessment suggests that the soils have suitable drainage characteristics for green infrastructure.

Impervio	ous Cover		ting Loads f		Runoff Volume from Impervious Cover (Mgal)		
%	sq. ft.	ТР	TN	TSS	For the 1.25" Water Quality Storm	For an Annual Rainfall of 44''	
82	29,497	1.4	14.9	135.4	0.023	0.81	

Recommended Green Infrastructure Practices	Recharge Potential (Mgal/yr)	TSS Removal Potential (lbs/yr)	Maximum Volume Reduction Potential (gal/storm)	Peak Discharge Reduction Potential (cu. ft./second)	Estimated Size (sq. ft.)	Estimated Cost
Bioretention systems	0.031	5	2,244	0.08	300	\$1,500
Stormwater planters	0.090	15	6,590	0.25	240	\$24,000





Reformed Church of Highland Park

- bioretention / rain gardens
- stormwater planters
- drainage areas
- [] property line
- 2012 Aerial: NJOIT, OGIS



SAINT MARY OF ZYROVICY CHURCH



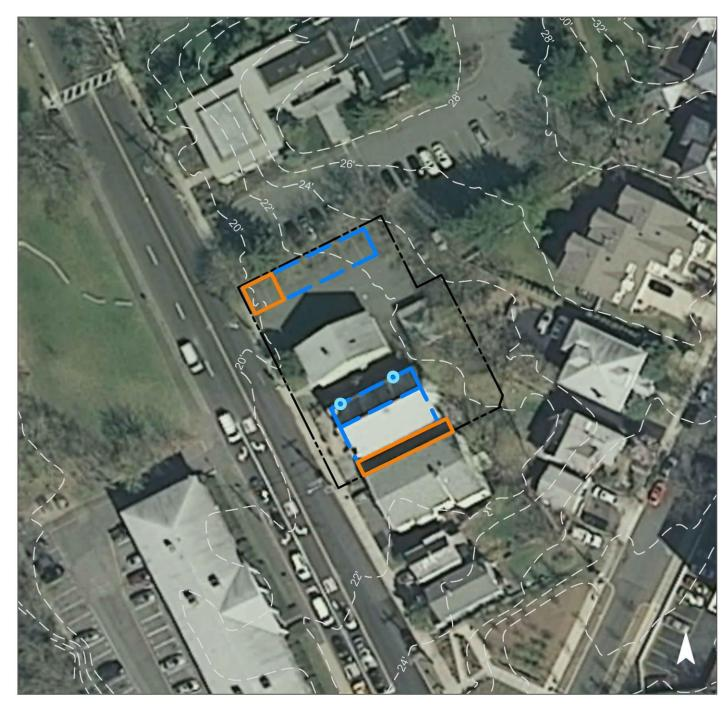
Subwatershed:	Lower Raritan River
Site Area:	15,556 sq. ft.
Address:	9 River Road Highland Park, NJ 08904
Block and Lot:	Block 183, Lot 19



Parking spaces can be repaved with porous asphalt to infiltrate parking lot runoff. Downspouts on the northern side of the building can also be disconnected into rainwater harvesting systems. The walkway on the southern side of the building can be repaved with porous asphalt in order to better manage the stormwater from the building. A preliminary soil assessment suggests that the soils have suitable drainage characteristics for green infrastructure.

Impervio	Impervious CoverExisting Loads from Impervious Cover (lbs/yr)				Runoff Volume from Impervious Cover (Mgal)					
%	sq. ft.	ТР	TN	TSS	For the 1.25" Water Quality Storm	For an Annual Rainfall of 44''				
47	7,342	0.4	3.7	33.7	0.006	0.20				

Recommended Green Infrastructure Practices	Recharge Potential (Mgal/yr)	TSS Removal Potential (lbs/yr)	Maximum Volume Reduction Potential (gal/storm)	Peak Discharge Reduction Potential (cu. ft./second)	Estimated Size (sq. ft.)	Estimated Cost	
Rainwater harvesting systems	0.019	3	681	0.05	681 (gal)	\$1,361	
Pervious pavements	0.090	15	6,627	0.25	1,100	\$27,500	





Saint Mary of Zyrovicy Church

- pervious pavements
- rainwater harvesting
- drainage areas
- [] property line
 - 2012 Aerial: NJOIT, OGIS



d. Summary of Existing Conditions

Summary of Existing Site Conditions

											Runoff Volumes from	m I.C
					Exi	Existing Annual Loads			I.C.	I.C.	Water Quality Storm	
Subwatershed/Site Name/GI Practices/Total Site Info	Area	Area	Block	Lot	TP	TN	TSS	I.C.	Area	Area	(1.25" over 2-hours)	Annual
	(ac)	(SF)			(lb/yr)	(lb/yr)	(lb/yr)	%	(ac)	(SF)	(Mgal)	(Mgal)
LOWER RARITAN RIVER SUBWATERSHED	29.91	1,302,854			34.2	357.9	3,254.0		16.27	708,724	0.552	19.44
All Saint's Episcopal Church Total Site Info	0.28	12,150	32	1	0.3	3.4	30.7	55	0.15	6,683	0.005	0.18
Bartle Elementary School Total Site Info	4.11	179,033	38	38	6.8	70.9	644.1	78	3.22	140,296	0.109	3.85
Children's House Montessori School/Trinity United Methodist Church Total Site Info	0.62	27,187	145	10	0.6	6.2	56.2	45	0.28	12,234	0.010	0.34
Complex at 31 River Road Total Site Info	1.02	44,266	183	24	1.8	18.6	168.8	83	0.84	36,767	0.029	1.01
Farmers Market Parking Lot Total Site Info	0.73	31,932	22	32.01	1.3	13.4	121.7	83	0.61	26,503	0.021	0.73
First Baptist Church of Highland Park Total Site Info	0.32	14,098	162	25	0.6	6.1	55.0	85	0.28	11,983	0.009	0.33
Highland Park Conservative Temple Total Site Info	1.01	43,916	33	2	1.6	16.6	150.9	75	0.75	32,866	0.026	0.90
Highland Park First Aid Squad Total Site Info	0.35	15,342	91	6	0.7	7.4	66.9	95	0.33	14,575	0.011	0.40
Highland Park Housing Authority Total Site Info	1.32	57,549	42	38	1.7	17.9	162.9	62	0.81	35,486	0.028	0.97
Highland Park Middle & High School Total Site Info	14.97	652,063	145	18	9.7	101.8	925.6	31	4.63	201,606	0.157	5.53
Highland Park Senior Center & Municipal Building Total Site Info	1.47	64,025	42	32	2.4	25.2	228.7	78	1.14	49,820	0.039	1.37

Summary of Existing Site Conditions

											Runoff Volumes from	n I.C.
					Exi	sting Annual	l Loads		I.C.	I.C.	Water Quality Storm	!
Subwatershed/Site Name/GI Practices/Total Site Info	Area	Area	Block	Lot	TP	TN	TSS	I.C.	Area	Area	(1.25" over 2-hours)	Annual
	(ac)	(SF)		(lb/yr) (lb/yr)		(lb/yr)	%	(ac)	(SF)	(Mgal)	(Mgal)	
Irving Primary School												
Total Site Info	2.10	91,387	93	2	4.1	43.1	392.2	93	1.96	85,430	0.067	2.34
Noah's Ark Academy												
Total Site Info	0.43	18,565	88	16	0.9	8.9	81.0	95	0.40	17,636	0.014	0.48
Reformed Church of Highland Park												
Total Site Info	0.82	35,785	22	29.01	1.4	14.9	135.4	82	0.68	29,497	0.023	0.81
Saint Mary Of Zyrovicy Church												
Total Site Info	0.36	15,556	183	19	0.4	3.7	33.7	47	0.17	7,342	0.006	0.20

e. Summary of Proposed Green Infrastructure Practices

Summary of Proposed Green Infrastruture Practices

	Potential Management Area				Max Volume	Peak Discharge					
			Recharge	TSS Removal	Reduction	Reduction	Size of	Unit		Total	I.C.
Subwatershed/Site Name/GI Practices/Total Site Info	Area	Area	Potential	Potential	Potential	Potential	BMP	Cost	Unit	Cost	Treated
	(SF)	(ac)	(Mgal/yr)	(lbs/yr)	(gal/storm)	(cfs)	(SF)	(\$)		(\$)	%
LOWER RARITAN RIVER SUBWATERSHED	137,417	3.15	2.971	497	254,127	9.88	31,855			\$581,814	19.4%
1 All Saint's Episcopal Church											
Pervious pavements	300	0.01	0.008	1	576	0.02	305	25	SF	\$7,625	4.5%
Rainwater harvesting systems	1,070	0.02	0.013	2	1,000	0.08	1,000	2	gal	\$2,000	16.0%
Total Site Info	1,370	0.03	0.021	4	1,576	0.10	1,305			\$9,625	16.0%
2 Bartle Elementary School											
Bioretention systems / rain gardens	34,272	0.79	0.893	149	65,525	2.46	9,600	5	SF	\$48,000	24.4%
Pervious pavements	2,500	0.06	0.065	11	4,780	0.18	500	25	SF	\$12,500	1.8%
Rainwater harvesting systems	1,850	0.04	0.048	8	3,500	0.13	3,500	2	gal	\$7,000	1.3%
Total Site Info	38,622	0.89	1.006	168	73,805	2.77	13,600		C	\$67,500	27.5%
3 Children's Montessori School/Trinity United Church											
Pervious pavements	280	0.01	0.007	1	539	0.02	280	25	SF	\$7,000	2.3%
Rainwater harvesting systems	1,725	0.04	0.045	8	1,613	0.12	1,613	2	gal	\$3,226	14.1%
Total Site Info	2,005	0.05	0.052	9	2,152	0.14	1,893		C	\$10,226	16.4%
4 Complex At 31 River Road											
Pervious pavements	9,875	0.23	0.122	20	18,880	0.71	1,970	25	SF	\$49,250	26.9%
Rainwater harvesting systems	400	0.01	0.010	2	374	0.03	374	2	gal	\$748	1.1%
Total Site Info	10,275	0.24	0.132	22	19,254	0.74	2,344		C	\$49,998	27.9%
5 Farmers Market Parking Lot											
Pervious pavements	24,900	0.57	0.307	51	47,603	1.79	4,900	25	SF	\$122,500	94.0%
Total Site Info	24,900	0.57	0.307	51	47,603	1.79	4,900			\$122,500	94.0%
6 First Baptist Church Of Highland Park											
Rainwater harvesting systems	1,050	0.02	0.027	5	982	0.08	982	2	gal	\$1,964	8.8%
Stormwater planters	1,136	0.03	0.030	5	2,169	0.08	160	100	SF	\$16,000	9.5%
Total Site Info	2,186	0.05	0.057	10	3,151	0.16	1,142			\$17,964	18.2%
7 Highland Park Conservative Temple											
Bioretention systems / rain gardens	1,200	0.03	0.031	5	2,296	0.09	300	5	SF	\$1,500	3.7%
Total Site Info	1,200	0.03	0.031	5	2,296	0.09	300			\$1,500	3.7%
Total Site Info	1,200	0.05	0.031	5	2,290	0.09	300			φ 1 ,500	5.

Summary of Proposed Green Infrastruture Practices

Detential Management Avea Subwittershed/Site Name/GI Practices/Total Site Info Detential Area (SF) Recharge (Weilia) (SF) ISS Removal Putential (Bbs/yt) Max Volume Putential (gal/siom) Max Volume Putential (gal/siom)		Dotontial	Managamant Aras			Max Volume	Peak Discharge					
Subwateshedsitie Name/CI Practices/Total Site Info Area (SF) Area (GF) Potential (GF) Potential (GF		Fotential	vianagement Area	Recharge	TSS Removal		U	Size of	Unit		Total	IC
(sF) (sc) (Mgallyr) (lbs-yr) (gal-storm) (efs) (SF) (S) (S) % 8 Highland Park First Aid Squad Ramware Investing systems 3,280 0.08 0.040 7 3,067 0.24 3,067 2.2 gal \$6,134 22.5% 9 Highland Park Horist All 3,280 0.08 0.040 7 3,067 0.24 3,067 2.2 gal \$6,134 22.5% </td <td>Subwatershed/Site Name/GI Practices/Total Site Info</td> <td>Area</td> <td>Δrea</td> <td>U</td> <td></td> <td></td> <td></td> <td></td> <td></td> <td>Unit</td> <td></td> <td></td>	Subwatershed/Site Name/GI Practices/Total Site Info	Area	Δrea	U						Unit		
Highland Park First Aid Squad Rainwater harvesting systems 3,280 0.08 0.040 7 3,067 0.24 3,067 2 gal \$6,134 22.5% 9 Highland Park Housing Authority Pervious pavements 5,300 0.12 0.065 11 10.076 0.38 1.250 25 SF \$31,250 14.9% 10 Highland Park Housing Authority Pervious pavements 5,300 0.12 0.065 11 10.076 0.38 1.250 25 SF \$31,250 14.9% 10 Highland Park Housing Authority Pervious pavements 5,300 0.12 0.065 11 10.076 0.38 1.250 15 \$51,250 14.9% 10 Highland Park Midle School & High School Highland Park Midle School & Alight School Highland Park Midle School & High School 14.825 0.34 0.386 65 28,342 1.07 4.300 2.0% 74 3.067 2.2% S S F \$5,000 2.0% 13.342 9.6% 2.2% 1.010	Subwatershed/She Tvaine/OFFFactices/Total She III0									Unit		
Rainwater harvesting systems 3.280 0.08 0.040 7 3.067 0.24 3.067 2 gal 5.134 22.5% 9 Highland Park Housing Authority Pervises pavements 5.300 0.12 0.065 11 10.076 0.38 1.250 25 SF 53.1250 14.9% 10 Highland Park Middle School & High School SF 53.1250 14.9% 10 Highland Park Middle School & High School Highland Park Middle School & High School SF 55.000 0.010 0.12 2 41 0.03 41.20 25 SF 55.000 2.0% 11 Highland Park Middle School & High School Highland Park Middle School & High School Highland Park Middle School & High School 25 SF 55.000 2.0% 57.10 2.0 9.00 5.5 SF 55.000 2.0% 7.4% Rainwater harvesting systems / nin gardens 9.400 0.322 0.502 8.4 36.408 1.39 5.721 SF S5.1.500 9.4%<		(51)	(dc)	(Ivigal/yi)	(103/ y1)	(gai/storiii)	(013)		(Ψ)		(Ψ)	70
Rainwater harvesting systems 3.280 0.08 0.040 7 3.067 0.24 3.067 2 gal 5.134 22.5% 9 Highland Park Housing Authority Pervises pavements 5.300 0.12 0.065 11 10.076 0.38 1.250 25 SF 53.1250 14.9% 10 Highland Park Middle School & High School SF 53.1250 14.9% 10 Highland Park Middle School & High School Highland Park Middle School & High School SF 55.000 0.010 0.12 2 41 0.03 41.20 25 SF 55.000 2.0% 11 Highland Park Middle School & High School Highland Park Middle School & High School Highland Park Middle School & High School 25 SF 55.000 2.0% 57.10 2.0 9.00 5.5 SF 55.000 2.0% 7.4% Rainwater harvesting systems / nin gardens 9.400 0.322 0.502 8.4 36.408 1.39 5.721 SF S5.1.500 9.4%<	8 Highland Park First Aid Squad											
Total Site Info 3,280 0.08 0.400 7 3,067 0.24 3,067 5,134 22,5% 9 Highland Park Housing Authority Pervious paxements 5,300 0.12 0.065 11 10,076 0.38 1,250 25 5F \$31,250 14.9% 10 Highland Park Middle School & High School Pervious paxements 4,000 0.09 0.104 17 7,645 0.29 50 5F \$55,000 2.0% 10 Highland Park Middle School & High School Pervious paxements 4,400 0.012 2 421 0.03 421 2 gal \$842 0.2% 11 Highland Park School & High School 19,275 0.44 0.502 84 36,408 1.39 5,721 2 gal \$842 0.2% 11 Highland Park School Center & Municipal Building 19,275 0.44 0.502 25 25 5F \$53,460 4,7% 11 Highland Park School 2,327 0.26 0.312 52 251 5F <td></td> <td>3,280</td> <td>0.08</td> <td>0.040</td> <td>7</td> <td>3,067</td> <td>0.24</td> <td>3,067</td> <td>2</td> <td>gal</td> <td>\$6,134</td> <td>22.5%</td>		3,280	0.08	0.040	7	3,067	0.24	3,067	2	gal	\$6,134	22.5%
Pervious pavements 5.300 0.12 0.065 11 10.076 0.38 1.250 25 8F \$31,250 14.9% 10 Highland Park Middle School & High School 5.300 0.09 0.104 17 7.645 0.29 1,000 5 8F \$5.00 2.0% Pervious pavements 14.825 0.34 0.366 65 28.342 1.07 4.300 25 8F \$5107.500 7.4% Rainwents 19.277 0.44 0.502 84 36,408 1.39 5,721 81 \$51.0 9.4% Pervious pavements 9.2670 0.22 0.252 42 18.468 0.69 2.526 5 F \$63.150 14.4% Pervious pavements 9.660 0.22 0.252 42 18.468 0.69 2.526 5 SF \$53.160 4.4% Pervious pavements 9.660 0.22 0.261 10 4.4	Total Site Info	3,280	0.08	0.040	7	3,067	0.24	3,067		C	\$6,134	22.5%
Pervious pavements 5.300 0.12 0.065 11 10.076 0.38 1.250 25 8F \$31,250 14.9% 10 Highland Park Middle School & High School 5.300 0.09 0.104 17 7.645 0.29 1,000 5 8F \$5.00 2.0% Pervious pavements 14.825 0.34 0.366 65 28.342 1.07 4.300 25 8F \$5107.500 7.4% Rainwents 19.277 0.44 0.502 84 36,408 1.39 5,721 81 \$51.0 9.4% Pervious pavements 9.2670 0.22 0.252 42 18.468 0.69 2.526 5 F \$63.150 14.4% Pervious pavements 9.660 0.22 0.252 42 18.468 0.69 2.526 5 SF \$53.160 4.4% Pervious pavements 9.660 0.22 0.261 10 4.4	9 Highland Park Housing Authority											
10 Highland Park Middle School & High School Bioretention systems / rain gardens 4,000 0.09 0.104 17 7,645 0.29 1,000 5 SF \$5,000 2.0% Pervious pavements 14,825 0.34 0.386 65 28,342 1.07 4,300 25 SF \$10,7500 7,4% Rainware harvesting systems 14,825 0.34 0.502 84 36,408 1.39 5,721 2 gal \$842 0.2% Total Site Info 19,275 0.44 0.502 84 36,408 1.39 5,721 \$11,3,342 9,6% 11 Highland Park Senior Center & Municipal Building Pervious pavements 9,660 0.22 0.252 42 18,468 0.69 2,526 25 SF \$63,150 19,4% Bioretention systems / rain gardens 2,327 0.05 0.061 10 4,451 0.17 528 56 56,790 24.1% 12 Irving Primary School Bioretention systems / rain gardens 2,750 0.06 0.072 12 5,258 0.20 700		5,300	0.12	0.065	11	10,076	0.38	1,250	25	SF	\$31,250	14.9%
Bioretention systems / rain gardens 4,000 0.09 0.104 17 7.645 0.29 1,000 5 SF \$5,000 2.0% Pervious pavements 14,825 0.34 0.386 65 2.8,342 1.07 4,300 22 SF \$107,500 7.4% Rainwater harvesting systems 450 0.01 0.012 2 421 0.03 421 2 843 0.2% 11 Highland Park Senior Center & Municipal Building	Total Site Info	5,300	0.12	0.065	11	10,076	0.38	1,250			\$31,250	14.9%
Pervious pavements 14,825 0.34 0.386 65 28,342 1.07 4.300 25 SF \$107,500 7.4% Rainwater harvesting systems 4.50 0.01 0.012 2 421 0.03 421 2 gal \$842 0.2% Total Site Info 19,275 0.44 0.502 84 36,408 1.39 57.21 still 3.342 9.6% 11 Highland Park Senior Center & Municipal Building Pervious pavements 9.660 0.22 0.252 42 18,468 0.69 2.526 25 SF \$65,790 24.1% Dioretention systems / rain gardens 2.327 0.05 0.061 10 4.451 0.17 528 S SF \$56,790 24.1% 12 Iving Primary School Bioretention systems / rain gardens 2.750 0.06 0.072 12 5.258 0.20 700 S SF \$3,500 3.2% \$3,50 3.2% \$3,50 3.2% \$3,50 3.2% \$3,50 3.2% \$3,500 3.2% \$3,500 3.2% \$3,50	10 Highland Park Middle School & High School											
Rainwater harvesting systems 450 0.01 0.012 2 421 0.03 421 2 gal \$842 0.2% 11 Highland Park Senior Center & Municipal Building Pervious pavements 9,660 0.22 0.252 42 18,468 0.69 2,526 25 SF \$63,150 19,4% 12 Devisions pavements 9,660 0.22 0.025 0.2 10 4,4451 0.17 528 5 SF \$63,100 4,7% 13 Bioretention systems / rain gardens 2,750 0.06 0.072 12 5,258 0.20 700 5 SF \$3,300 3,2% 13 Noah's Ark Academy Pervious pavements 5,450 0.13 0.142 24 10,420 0.39 1,125 25 SF \$28,125 30.9% 14 Reformed Church of Highland Park Bioretention systems / rain gardens 1,175 0.03 0.031 5 5,450 0.35 6,590 0.25 240 100 SF \$28,125 30.9% 14 Reformed Church of Highland Park Bioretention systems / rain gardens </td <td>Bioretention systems / rain gardens</td> <td>4,000</td> <td>0.09</td> <td>0.104</td> <td>17</td> <td>7,645</td> <td>0.29</td> <td>1,000</td> <td>5</td> <td>SF</td> <td>\$5,000</td> <td>2.0%</td>	Bioretention systems / rain gardens	4,000	0.09	0.104	17	7,645	0.29	1,000	5	SF	\$5,000	2.0%
Total Site Info 19,275 0.44 0.502 84 36,408 1.39 5,721 \$113,342 9,6% 11 Highland Park Senior Center & Municipal Building Pervious pavements Bioretention systems / rain gardens 9,660 0.22 0.252 42 18,468 0.69 2,526 25 SF \$63,150 19,4% Bioretention systems / rain gardens 2,327 0.05 0.061 10 4,451 0.17 528 5 SF \$63,700 24.1% 12 Irving Primary School Bioretention systems / rain gardens 2,750 0.06 0.072 12 5,258 0.20 700 5 SF \$3,500 3.2% 13 Noah's Ark Academy Pervious pavements 5,450 0.13 0.142 24 10,420 0.39 1,125 25 SF \$28,125 30.9% 14 Reformed Church of Highland Park Bioretention systems / rain gardens 1,175 0.03 0.031 5 2,244 0.08 300 5 SF \$1,500 4.0% 13 Noah's Ark Academy Pervious pavements 3,448 0.08 0.090 <td< td=""><td>Pervious pavements</td><td>14,825</td><td>0.34</td><td>0.386</td><td>65</td><td>28,342</td><td>1.07</td><td>4,300</td><td>25</td><td>SF</td><td>\$107,500</td><td>7.4%</td></td<>	Pervious pavements	14,825	0.34	0.386	65	28,342	1.07	4,300	25	SF	\$107,500	7.4%
11 Highland Park Senior Center & Municipal Building Pervious pavements Bioretention systems / rain gardens 9,660 0.22 0.252 42 18,468 0.69 2,526 25 SF \$63,150 19,4% Bioretention systems / rain gardens 2,327 0.05 0.061 10 4,451 0.17 528 5 SF \$52,640 4,7% 12 Irving Primary School Bioretention systems / rain gardens 2,750 0.06 0.072 12 5,258 0.20 700 5 SF \$33,500 3.2% 13 Noah's Ark Academy Pervious pavements 5,450 0.13 0.142 24 10,420 0.39 1,125 25 SF \$28,125 30.9% 14 Reformed Church of Highland Park Bioretention systems / rain gardens 1,175 0.03 0.031 5 2,244 0.08 300 5 SF \$24,100 11,125 35 \$24,000 11.7% \$24,125 30.9% 13 Noah's Ark Academy Pervious Bavements 5,450 0.13 0.142 24 10,420 0.39 1,125 25 SF \$28,125 <td>Rainwater harvesting systems</td> <td>450</td> <td>0.01</td> <td>0.012</td> <td>2</td> <td>421</td> <td>0.03</td> <td>421</td> <td>2</td> <td>gal</td> <td>\$842</td> <td>0.2%</td>	Rainwater harvesting systems	450	0.01	0.012	2	421	0.03	421	2	gal	\$842	0.2%
Pervious pavements 9,660 0.22 0.252 42 18,468 0.69 2,526 25 SF \$63,150 19.4% Bioretention systems / rain gardens 2,327 0.05 0.061 10 4,451 0.17 528 5 SF \$2,040 4.7% Total Site Info 11,987 0.28 0.312 52 22,919 0.86 3,054 S SF \$3,500 3.2% 12 Irving Primary School S SF \$3,500 0.06 0.072 12 5,258 0.20 700 S SF \$3,500 3.2% 13 Noah's Ark Academy Stefon 0.13 0.142 24 10,420 0.39 1,125 25 SF \$28,125 30.9% 14 Reformed Church of Highland Park Stormater planters 3,448 0.08 0.090 15 5,590 0.23 540 55 SF \$24,000 11.7% 15 Saint Mary of Zyroicy Church 3,466 0.08 0.090 15 5,6590 0.25 240 100 <t< td=""><td>Total Site Info</td><td>19,275</td><td>0.44</td><td>0.502</td><td>84</td><td>36,408</td><td>1.39</td><td>5,721</td><td></td><td></td><td>\$113,342</td><td>9.6%</td></t<>	Total Site Info	19,275	0.44	0.502	84	36,408	1.39	5,721			\$113,342	9.6%
Bioretention systems / rain gardens 2,327 11,987 0.05 0.28 0.061 0.312 10 52 4,451 22,919 0.17 0.86 528 3,054 5 SF \$2,640 \$65,790 4.7% 24.1% 12 Irving Primary School Bioretention systems / rain gardens 2,750 0.06 0.072 12 5,258 0.20 700 5 SF \$3,500 3.2% 13 Noah's Ark Academy Pervious pavements Total Site Info 5,450 0.13 0.142 24 10,420 0.39 1,125 25 SF \$28,125 30.9% 14 Reformed Church of Highland Park Stormater planters Total Site Info 1,175 0.03 0.031 5 2,244 0.08 300 5 SF \$31,000 11.7% 15 Saint Mary of Zyrovicy Church Rainwater harvesting systems 3,466 0.08 0.090 15 6,627 0.25 1,100 25 SF \$27,500 47.2% 15 Saint Mary of Zyrovicy Church Rainwater harvesting systems 3,466 0.08 0.090 15 6,627 0.25 1,100 25 SF \$27,500 47.2% 14 <	11 Highland Park Senior Center & Municipal Building											
Total Site Info 11,987 0.28 0.312 52 22,919 0.86 3,054 \$65,790 24.1% 12 Irving Primary School Bioretention systems / rain gardens 2,750 0.06 0.072 12 5,258 0.20 700 5 SF \$3,500 3.2% 13 Noah's Ark Academy Pervious pavements 5,450 0.13 0.142 24 10,420 0.39 1,125 25 SF \$28,125 30.9% 14 Reformed Church of Highland Park Bioretention systems / rain gardens 1,175 0.03 0.031 5 2,244 0.08 300 5 SF \$1,500 4.0% 14 Reformed Church of Highland Park Bioretention systems / rain gardens 1,175 0.03 0.031 5 6,590 0.25 240 100 SF \$24,000 11.7% 15 Saint Mary of Zyrovicy Church Rainwater harvesting systems 3,466 0.08 0.090 15 6,627 0.25 1,100 25 SF \$27,500 47.2% 15 Saint Mary of Zyrovicy Church Rainwater harvesting systems 728 0.02 0.019 3 681 0.05 681	Pervious pavements	9,660	0.22	0.252	42	18,468	0.69	2,526	25	SF	\$63,150	19.4%
12 Irving Primary School Bioretention systems / rain gardens 2,750 0.06 0.072 12 5,258 0.20 700 5 SF \$3,500 3.2% 13 Noah's Ark Academy Pervious pavements Total Site Info 5,450 0.13 0.142 24 10,420 0.39 1,125 25 SF \$28,125 30.9% 14 Reformed Church of Highland Park Bioretention systems / rain gardens Stormater planters 1,175 0.03 0.031 5 2,244 0.08 300 5 SF \$1,500 4.0% 15 Saint Mary of Zyrovicy Church Pervious pavements 3,466 0.08 0.090 15 6,627 0.25 1,100 25 SF \$27,500 47.2% 15 Saint Mary of Zyrovicy Church Rainwater harvesting systems 728 0.02 0.019 3 681 0.05 681 2 gal \$1,361 9.9%	Bioretention systems / rain gardens	2,327	0.05	0.061	10	4,451	0.17	528	5	SF	\$2,640	4.7%
Bioretention systems / rain gardens 2,750 0.06 0.072 12 5,258 0.20 700 5 SF \$3,500 3.2% I3 Noah's Ark Academy Pervious pavements 5,450 0.13 0.142 24 10,420 0.39 1,125 25 SF \$28,125 30.9% 14 Reformed Church of Highland Park Bioretention systems / rain gardens 1,175 0.03 0.031 5 2,244 0.08 300 5 SF \$1,500 4.0% 15 Stormater planters Total Site Info 1,175 0.03 0.031 5 2,244 0.08 300 5 SF \$1,500 4.0% 17.7% 0.4623 0.11 0.120 20 8,834 0.33 540 55 \$24,000 11.7% 15 Saint Mary of Zyrovicy Church Rainwater harvesting systems 3,466 0.08 0.090 15 6,627 0.25 1,100 25 SF \$27,500 47.2% 15 Saint Mary of Zyrovicy Church Rainwater harvesting systems 3,466 0.08 0.090 15 6,627 0.25 </td <td>Total Site Info</td> <td>11,987</td> <td>0.28</td> <td>0.312</td> <td>52</td> <td>22,919</td> <td>0.86</td> <td>3,054</td> <td></td> <td></td> <td>\$65,790</td> <td>24.1%</td>	Total Site Info	11,987	0.28	0.312	52	22,919	0.86	3,054			\$65,790	24.1%
Total Site Info 2,750 0.06 0.072 12 5,258 0.20 700 \$3,500 3.2% 13 Noah's Ark Academy Pervious pavements 5,450 0.13 0.142 24 10,420 0.39 1,125 25 SF \$28,125 30.9% 14 Reformed Church of Highland Park Bioretention systems / rain gardens 1,175 0.03 0.031 5 2,244 0.08 300 5 SF \$1,00 4.0% 15 Saint Mary of Zyrovicy Church Pervious pavements 3,466 0.08 0.090 15 6,627 0.25 1,100 25 SF \$27,500 47.2% 15 Saint Mary of Zyrovicy Church Rainwater harvesting systems 3,466 0.08 0.090 15 6,627 0.25 1,100 25 SF \$27,500 47.2% 26 0.019 3 681 0.05 681 2 gal \$1,361 9.9%	12 Irving Primary School											
13 Noah's Ark Academy Pervious pavements 5,450 0.13 0.142 24 10,420 0.39 1,125 25 SF \$28,125 30.9% Total Site Info 5,450 0.13 0.142 24 10,420 0.39 1,125 \$25 SF \$28,125 30.9% 14 Reformed Church of Highland Park Bioretention systems / rain gardens 1,175 0.03 0.031 5 2,244 0.08 300 5 SF \$1,500 4.0% Stormater planters 3,448 0.08 0.090 15 6,590 0.25 240 100 SF \$22,500 11.7% Total Site Info 4,623 0.11 0.120 20 8,834 0.33 540 \$25,500 15.7% 15 Saint Mary of Zyrovicy Church	Bioretention systems / rain gardens	2,750	0.06	0.072	12	5,258	0.20	700	5	SF	\$3,500	3.2%
Pervious pavements 5,450 0.13 0.142 24 10,420 0.39 1,125 25 SF \$28,125 30.9% Total Site Info 5,450 0.13 0.142 24 10,420 0.39 1,125 25 SF \$28,125 30.9% 14 Reformed Church of Highland Park	Total Site Info	2,750	0.06	0.072	12	5,258	0.20	700			\$3,500	3.2%
Total Site Info 5,450 0.13 0.142 24 10,420 0.39 1,125 \$28,125 30.9% 14 Reformed Church of Highland Park	13 Noah's Ark Academy											
14 Reformed Church of Highland Park Bioretention systems / rain gardens 1,175 0.03 0.031 5 2,244 0.08 300 5 SF \$1,500 4.0% Stormater planters 3,448 0.08 0.090 15 6,590 0.25 240 100 SF \$24,000 11.7% Total Site Info 4,623 0.11 0.120 20 8,834 0.33 540 \$25,500 15.7% 15 Saint Mary of Zyrovicy Church	Pervious pavements	5,450	0.13	0.142	24	10,420	0.39	1,125	25	SF	\$28,125	30.9%
Bioretention systems / rain gardens 1,175 0.03 0.031 5 2,244 0.08 300 5 SF \$1,500 4.0% Stormater planters 3,448 0.08 0.090 15 6,590 0.25 240 100 SF \$24,000 11.7% Total Site Info 4,623 0.11 0.120 20 8,834 0.33 540 \$25,500 15.7% 15 Saint Mary of Zyrovicy Church	Total Site Info	5,450	0.13	0.142	24	10,420	0.39	1,125			\$28,125	30.9%
Stormater planters 3,448 0.08 0.090 15 6,590 0.25 240 100 SF \$24,000 11.7% Total Site Info 4,623 0.11 0.120 20 8,834 0.33 540 \$25,500 15.7% 15 Saint Mary of Zyrovicy Church	14 Reformed Church of Highland Park											
Total Site Info4,6230.110.120208,8340.33540\$25,50015.7%15Saint Mary of Zyrovicy Church Pervious pavements Rainwater harvesting systems3,4660.080.090156,6270.251,10025SF\$27,50047.2%80.020.01936810.056812gal\$1,3619.9%	Bioretention systems / rain gardens	1,175	0.03	0.031	5	2,244	0.08	300	5	SF	\$1,500	4.0%
15 Saint Mary of Zyrovicy Church Pervious pavements 3,466 0.08 0.090 15 6,627 0.25 1,100 25 SF \$27,500 47.2% Rainwater harvesting systems 728 0.02 0.019 3 681 0.05 681 2 gal \$1,361 9.9%	Stormater planters	3,448	0.08	0.090	15	6,590	0.25	240	100	SF	\$24,000	11.7%
Pervious pavements3,4660.080.090156,6270.251,10025SF\$27,50047.2%Rainwater harvesting systems7280.020.01936810.056812gal\$1,3619.9%	Total Site Info	4,623	0.11	0.120	20	8,834	0.33	540			\$25,500	15.7%
Rainwater harvesting systems 728 0.02 0.019 3 681 0.05 681 2 gal \$1,361 9.9%	15 Saint Mary of Zyrovicy Church											
	1							,				
Total Site Info4,1940.100.109187,3080.301,781\$28,86157.1%									2	gal		
	Total Site Info	4,194	0.10	0.109	18	7,308	0.30	1,781			\$28,861	57.1%