



Draft

Impervious Cover Assessment for Long Branch, Monmouth County, New Jersey

Prepared for Long Branch by the Rutgers Cooperative Extension Water Resources Program

February 10, 2016



Introduction

Pervious and impervious are terms that are used to describe the ability or inability of water to flow through a surface. When rainfall hits a surface, it can soak into the surface or flow off the surface. Pervious surfaces are those which allow stormwater to readily soak into the soil and recharge groundwater. When rainfall drains from a surface, it is called "stormwater" runoff (Figure 1). An impervious surface can be any material that has been placed over soil that prevents water from soaking into the ground. Impervious surfaces include paved roadways, parking lots, sidewalks, and rooftops. As impervious areas increase, so does the volume of stormwater runoff.



Figure 1: Stormwater draining from a parking lot

New Jersey has many problems due to stormwater runoff, including:

- <u>Pollution</u>: According to the 2010 New Jersey Water Quality Assessment Report, 90% of the assessed waters in New Jersey are impaired, with urban-related stormwater runoff listed as the most probable source of impairment (USEPA, 2013). As stormwater flows over the ground, it picks up pollutants including animal waste, excess fertilizers, pesticides, and other toxic substances. These pollutants are then able to enter waterways.
- <u>Flooding</u>: Over the past decade, the state has seen an increase in flooding. Communities around the state have been affected by these floods. The amount of damage caused also has increased greatly with this trend, costing billions of dollars over this time span.

• <u>Erosion</u>: Increased stormwater runoff causes an increase in the velocity of flows in our waterways. The increased velocity after storm events erodes stream banks and shorelines, degrading water quality. This erosion can damage local roads and bridges and cause harm to wildlife.

The primary cause of the pollution, flooding, and erosion problems is the quantity of impervious surfaces draining directly to local waterways. New Jersey is one of the most developed states in the country. Currently, the state has the highest percent of impervious cover in the country at 12.1% of its total area (Nowak & Greenfield, 2012). Many of these impervious surfaces are directly connected to local waterways (i.e., every drop of rain that lands on these impervious surfaces ends up in a local river, lake, or bay without any chance of being treated or soaking into the ground). To repair our waterways, reduce flooding, and stop erosion, stormwater runoff from impervious surfaces has to be better managed. Surfaces need to be disconnected with green infrastructure to prevent stormwater runoff from flowing directly into New Jersey's waterways. Disconnection redirects runoff from paving and rooftops to pervious areas in the landscape.

Green infrastructure is an approach to stormwater management that is cost-effective, sustainable, and environmentally friendly. Green infrastructure projects capture, filter, absorb, and reuse stormwater to maintain or mimic natural systems and to treat runoff as a resource. As a general principal, green infrastructure practices use soil and vegetation to recycle stormwater runoff through infiltration and evapotranspiration. When used as components of a stormwater management system, green infrastructure practices such as bioretention, green roofs, porous pavement, rain gardens, and vegetated swales can produce a variety of environmental benefits. In addition to effectively retaining and infiltrating rainfall, these technologies can simultaneously help filter air pollutants, reduce energy demands, mitigate urban heat islands, and sequester carbon while also providing communities with aesthetic and natural resource benefits (USEPA, 2013).

The first step to reducing the impacts from impervious surfaces is to conduct an impervious cover assessment. This assessment can be completed on different scales: individual lot, municipality, or watershed. Impervious surfaces need to be identified for stormwater management. Once impervious surfaces have been identified, there are three steps to better manage these surfaces.

- 1. *Eliminate surfaces that are not necessary.* For example, a paved courtyard at a public school could be converted to a grassed area.
- 2. *Reduce or convert impervious surfaces.* There may be surfaces that are required to be hardened, such as roadways or parking lots, but could be made smaller and still be functional. A parking lot that has two-way car ways could be converted to one-way car ways. There also are permeable paving materials such as porous asphalt, pervious concrete, or permeable paving stones that could be substituted for impermeable paving materials (Figure 2).
- Disconnect impervious surfaces from flowing directly to local waterways. There are many ways to capture, treat, and infiltrate stormwater runoff from impervious surfaces. Opportunities may exist to reuse this captured water.



Figure 2: Rapid infiltration of water through porous pavement is demonstrated at the USEPA Edison New Jersey test site

Long Branch Impervious Cover Analysis

Located in Monmouth County in central New Jersey, Long Branch covers approximately 6.3 square miles east of Eatontown. Figures 3 and 4 illustrate that Long Branch is dominated by urban land uses. A total of 86.8% of the municipality's land use is classified as urban. Of the urban land in Long Branch, medium density residential is the dominant land use (Figure 5).

The literature suggests a link between impervious cover and stream ecosystem impairment starting at approximately 10% impervious surface cover (Schueler, 1994; Arnold and Gibbons, 1996; May et al., 1997). Impervious cover may be linked to the quality of lakes, reservoirs, estuaries, and aquifers (Caraco et al., 1998), and the amount of impervious cover in a watershed can be used to project the current and future quality of streams. Based on the scientific literature, Caraco et al. (1998) classified urbanizing streams into the following three categories: sensitive streams, impacted streams, and non-supporting streams. Sensitive steams typically have a watershed impervious surface cover from 0 - 10%. Impacted streams have a watershed impervious cover ranging from 11-25% and typically show clear signs of degradation from urbanization. Non-supporting streams have a watershed impervious cover of greater than 25%; at this high level of impervious cover, streams are simply conduits for stormwater flow and no longer support a diverse stream community.

The New Jersey Department of Environmental Protection's (NJDEP) 2007 land use/land cover geographical information system (GIS) data layer categorizes Long Branch into many unique land use areas, assigning a percent impervious cover for each delineated area. These impervious cover values were used to estimate the impervious coverage for Long Branch. Based upon the 2007 NJDEP land use/land cover data, approximately 38.9% of Long Branch has impervious cover. This level of impervious cover suggests that the streams in Long Branch are non-supporting streams.

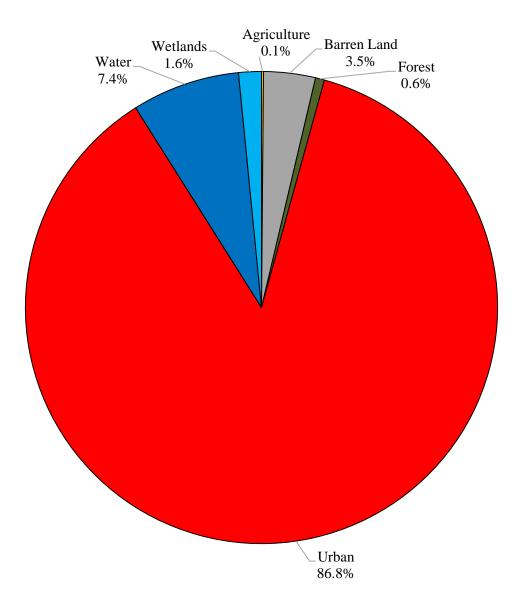


Figure 3: Pie chart illustrating the land use in Long Branch

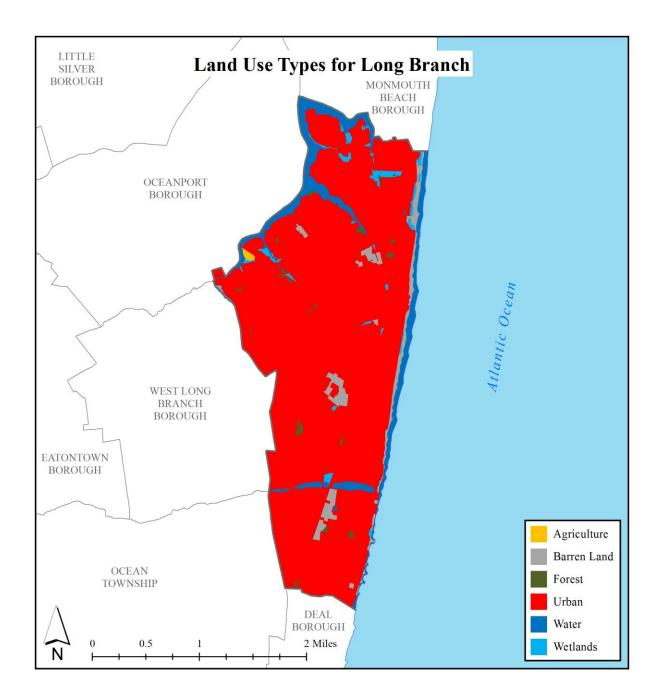


Figure 4: Map illustrating the land use in Long Branch

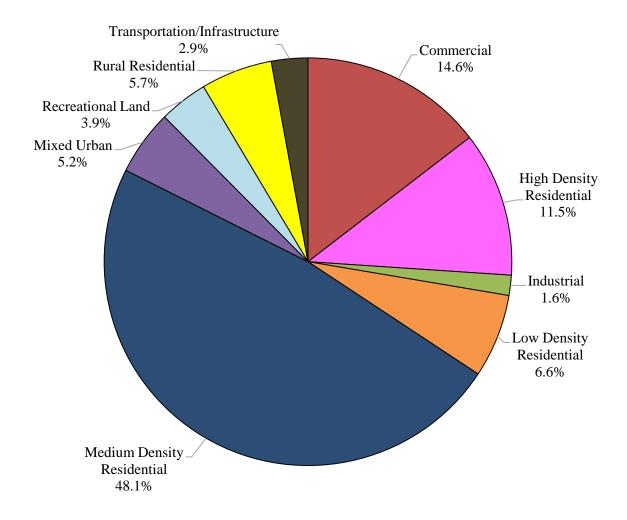


Figure 5: Pie chart illustrating the various types of urban land use in Long Branch

Water resources are typically managed on a watershed/subwatershed basis; therefore an impervious cover analysis was performed for each subwatershed within Long Branch (Table 1 and Figure 6). On a subwatershed basis, impervious cover ranges from 4.6% in the Atlantic Coast subwatershed to 42.9% in the Branchport Creek subwatershed. Evaluating impervious cover on a subwatershed basis allows the municipality to focus impervious cover reduction or disconnection efforts in the subwatersheds where frequent flooding occurs.

In developed landscapes, stormwater runoff from parking lots, driveways, sidewalks, and rooftops flows to drainage pipes that feed the sewer system. The cumulative effect of these impervious surfaces and thousands of connected downspouts reduces the amount of water that can infiltrate into soils and greatly increases the volume and rate of runoff that flows to waterways. Stormwater runoff volumes (specific to Long Branch, Monmouth County) associated with impervious surfaces were calculated for the following storms: the New Jersey water quality design storm of 1.25 inches of rain, an annual rainfall of 44 inches, the 2-year design storm (3.4 inches of rain), the 10-year design storm (5.2 inches of rain), and the 100-year design storm (8.9 inches of rain). These runoff volumes are summarized in Table 2. A substantial amount of rainwater drains from impervious surfaces in Long Branch City. For example, if the stormwater runoff from one water quality storm (1.25 inches of rain) in the Whale Pond Brook was harvested and purified, it could supply water to 1,071 homes for one year¹.

¹ Assuming 300 gallons per day per home

Subwatershed	Total Area		Land Use Area		Water Area		Impervious Cover		
Subwatersneu	(ac)	(mi ²)	(ac)	(mi ²)	(ac)	(mi ²)	(ac)	(mi ²)	(%)
Atlantic Coast	140.6	0.22	45.5	0.07	95.1	0.15	2.1	0.00	4.6%
Branchport Creek	2,629.8	4.11	2,493.7	3.90	136.1	0.21	1,068.8	1.67	42.9%
Poplar Brook	367.1	0.57	366.3	0.57	0.8	0.00	92.1	0.14	25.1%
Whale Pond Brook	368.0	0.58	340.7	0.53	27.4	0.04	98.2	0.15	28.8%
Total	3,505.5	5.48	3,246.2	5.07	259.3	0.41	1,261.1	1.97	38.9%

Table 1: Impervious cover analysis by subwatershed for Long Branch

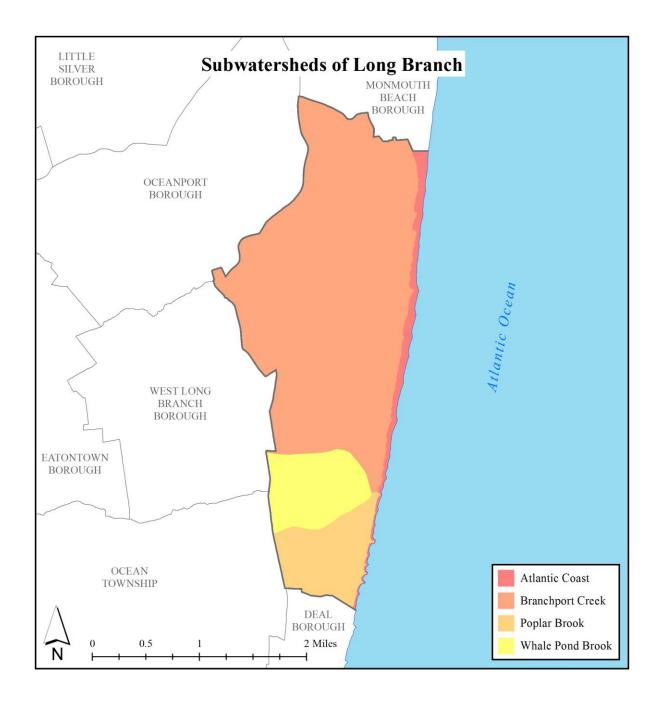


Figure 6: Map of the subwatersheds in Long Branch

Subwatershed	Total Runoff Volume for the 1.25'' NJ Water Quality Storm (Mgal)	Total Runoff Volume for the NJ Annual Rainfall of 44'' (Mgal)	Total Runoff Volume for the 2-Year Design Storm (3.4'') (Mgal)	Total Runoff Volume for the 10-Year Design Storm (5.2'') (Mgal)	Total Runoff Volume for the 100-Year Design Storm (8.9'') (Mgal)
Atlantic Coast	0.1	2.5	0.2	0.3	0.5
Branchport Creek	36.3	1,277	98.7	150.9	258.3
Poplar Brook	3.1	109.9	8.5	13.0	22.3
Whale Pond Brook	3.3	117.3	9.06	13.9	23.7
Total	42.8	1,507	116.4	178.1	304.8

 Table 2: Stormwater runoff volumes from impervious surfaces by subwatershed in Long Branch

The next step is to set a reduction goal for impervious area in each subwatershed. Based upon the Rutgers Cooperative Extension (RCE) Water Resources Program's experience, a 10% reduction would be a reasonably achievable reduction for these subwatersheds in Long Branch. While it may be difficult to eliminate paved areas or replace paved areas with permeable pavement, it is relatively easy to identify impervious surfaces that can be disconnected using green infrastructure practices. For all practical purposes, disconnecting an impervious surface from a storm sewer system or a water body is an "impervious area reduction." The RCE Water Resources Program recommends that all green infrastructure practices that are installed to disconnect impervious surfaces should be designed for the 2-year design storm (3.4 inches of rain over 24-hours). Although this results in management practices that are slightly over-designed by NJDEP standards, which require systems to be designed for the New Jersey water quality storm (1.25 inches of rain over 2-hours), these systems will be able to handle the increase in storm intensities that are expected to occur due to climate change. By designing these management practices for the 2-year design storm, these practices will be able to manage 95% of the annual rainfall volume. The recommended annual reductions in runoff volumes are shown in Table 3.

As previously mentioned, once impervious surfaces have been identified, the next steps for managing impervious surfaces are to 1) eliminate surfaces that are not necessary, 2) reduce or convert impervious surfaces to pervious surfaces, and 3) disconnect impervious surfaces from flowing directly to local waterways.

Elimination of Impervious Surfaces

One method to reduce impervious cover is to "depave." Depaving is the act of removing paved impervious surfaces and replacing them with pervious soil and vegetation that will allow for the infiltration of rainwater. Depaving leads to the re-creation of natural space that will help reduce flooding, increase wildlife habitat, and positively enhance water quality as well as beautify neighborhoods. Depaving also can bring communities together around a shared vision to work together to reconnect their neighborhood to the natural environment.

Subwatershed	Recommended Impervious Area Reduction (10%) (ac)	Annual Runoff Volume Reduction ² (MGal)
Atlantic Coast	0.2	0.2
Branchport Creek	106.9	121.3
Poplar Brook	9.2	10.4
Whale Pond Brook	9.8	11.1
Total	126.1	143.1

Table 3: Impervious cover reductions by subwatershed in Long Branch


² Annual Runoff Volume Reduction =

Acres of impervious cover x 43,560 ft²/ac x 44 in x (1 ft/12 in) x 0.95 x (7.48 gal/ft³) x (1 MGal/1,000,000 gal) All green infrastructure should be designed to capture the first 3.4 inches of rain from each storm. This would allow the green infrastructure to capture 95% of the annual rainfall of 44 inches.

Pervious Pavement

There are four different types of permeable pavement systems that are commonly being used throughout the country to reduce the environmental impacts from impervious surfaces. These surfaces include pervious concrete, porous asphalt, interlocking concrete pavers, and grid pavers.

"Permeable pavement is a stormwater drainage system that allows rainwater and runoff to move through the pavement's surface to a storage layer below, with the water eventually seeping into the underlying soil. Permeable pavement is beneficial to the environment because it can reduce stormwater volume, treat stormwater water quality, replenish the groundwater supply, and lower air temperatures on hot days (Rowe, 2012)."



Permeable surfaces: (A) pervious concrete, (B) porous asphalt, (C) interlocking concrete pavers, (D) grid pavers (Rowe, 2012)

Pervious concrete and porous asphalt are the most common of the permeable surfaces. They are similar to regular concrete and asphalt but without the fine materials. This allows water to quickly pass through the material into an underlying layered system of stone that holds the water allowing it to infiltrate into the underlying uncompacted soil.

Impervious Cover Disconnection Practices

By redirecting runoff from paving and rooftops to pervious areas in the landscape, the amount of directly connected impervious area in a drainage area can be greatly reduced. There are many cost-effective ways to disconnect impervious surfaces from local waterways.

• <u>Simple Disconnection</u>: This is the easiest and least costly method to reduce stormwater runoff for smaller storm events. Instead of piping rooftop runoff to the street where it enters the catch basin and is piped to the river, the rooftop runoff is released onto a grassed area to allow the water to be filtered by the grass and soak into the ground. A healthy lawn

typically can absorb the first one to two inches of stormwater runoff from a rooftop. Simple disconnection also can be used to manage stormwater runoff from paved areas. Designing a parking lot or driveway to drain onto a grassed area, instead of the street, can dramatically reduce pollution and runoff volumes.

• <u>Rain Gardens</u>: Stormwater can be diverted into shallow landscaped depressed areas (i.e., rain gardens) where the vegetation filters the water, and it is allowed to soak into the ground. Rain gardens, also known as bioretention systems, come in all shapes and sizes and can be designed to disconnect a variety of impervious surfaces (Figure 7).



Figure 7: Rain garden outside the RCE of Gloucester County office which was designed to disconnect rooftop runoff from the local storm sewer system

• <u>Rainwater Harvesting</u>: Rainwater harvesting includes the use of rain barrels and cisterns (Figures 8a and 8b). These can be placed below downspouts to collect rooftop runoff. The collected water has a variety of uses including watering plants and washing cars. This practice also helps cut down on the use of potable water for nondrinking purposes. It is important to divert the overflow from the rainwater harvesting system to a pervious area.



Figure 8a: Rain barrel used to disconnect a downspout with the overflow going to a flower bed



Figure 8b: A 5,000 gallon cistern used to disconnect the rooftop of the Department of Public Works in Clark Township to harvest rainwater for nonprofit car wash events

Examples of Opportunities in Long Branch

To address the impact of stormwater runoff from impervious surfaces, the next step is to identify opportunities in the municipality for eliminating, reducing, or disconnecting directly connected impervious surfaces. To accomplish this task, an impervious cover reduction action plan should be prepared. Aerial photographs are used to identify sites with impervious surfaces in the municipality that may be suitable for inclusion in the action plan. After sites are identified, site visits are conducted to photo-document all opportunities and evaluate the feasibility of eliminating, reducing or disconnecting directly connected impervious surfaces. A brief description of each site discussing the existing conditions and recommendations for treatment of the impervious surfaces is developed. After a number of sites have been selected for inclusion in the action plan, concept plans and detailed green infrastructure information sheets are prepared for a selection of representative sites.

For Long Branch, three sites have been included in this assessment. Examples of concept plans and detailed green infrastructure information sheets are provided in Appendix A. The detailed green infrastructure information sheets describe existing conditions and issues, proposed solutions, anticipated benefits, possible funding sources, potential partners and stakeholders, and estimated costs. Additionally, each project has been classified as a mitigation opportunity for recharge potential, total suspended solids removal, and stormwater peak reduction. Finally, these detailed green infrastructure information sheets provide an estimate of gallons of stormwater captured and treated per year by each proposed green infrastructure practice. The concept plans provide an aerial photograph of the site and details of the proposed green infrastructure practices.

Conclusions

Long Branch can reduce flooding and improve its waterways by better managing stormwater runoff from impervious surfaces. This impervious cover assessment is the first step toward better managing stormwater runoff. The next step is to develop an action plan to eliminate, reduce, or disconnect impervious surfaces where possible and practical. Many of the highly effective disconnection practices are inexpensive. The entire community can be engaged in implementing these disconnection practices.

17

References

Arnold, C.L. Jr. and C.J. Gibbons. 1996. Impervious Surface Coverage The Emergence of a Key Environmental Indicator. *Journal of the American Planning Association* 62(2): 243-258.

Caraco, D., R. Claytor, P. Hinkle, H. Kwon, T. Schueler, C. Swann, S. Vysotsky, and J. Zielinski. 1998. Rapid Watershed Planning Handbook. A Comprehensive Guide for Managing Urbanizing Watersheds. Prepared by Center For Watershed Protection, Ellicott City, MD. Prepared for U.S. Environmental Protection Agency, Office of Wetlands, Oceans and Watersheds and Region V. October 1998.

May, C.W., R.R. Horner, J.R. Karr, B.W. Mar, E.G. Welch. 1997. Effects of Urbanization on Small Streams in the Puget Sound Lowland Ecoregion. *Watershed Protection Techniques* 2(4): 483-493.

Nowak, D. J., and E. J. Greenfield, 2012. Trees and Impervious Cover in the United States. *Landscape and Urban Planning* 107 (2012): 21-30. http://www.nrs.fs.fed.us/pubs/jrnl/2012/nrs_2012_nowak_002.pdf

Rowe, A., 2012. Green Infrastructure Practices: An Introduction to Permeable Pavement. Rutgers NJAES Cooperative Extension, FS1177, pp. 4. http://njaes.rutgers.edu/pubs/publication.asp?pid=FS1177


Schueler, T. 1994. The Importance of Imperviousness. *Watershed Protection Techniques*1(3): 100-111.

United States Environmental Protection Agency (USEPA), 2013. Watershed Assessment, Tracking, and Environmental Results, New Jersey Water Quality Assessment Report. <u>http://ofmpub.epa.gov/waters10/attains_state.control?p_state=NJ</u> Appendix A

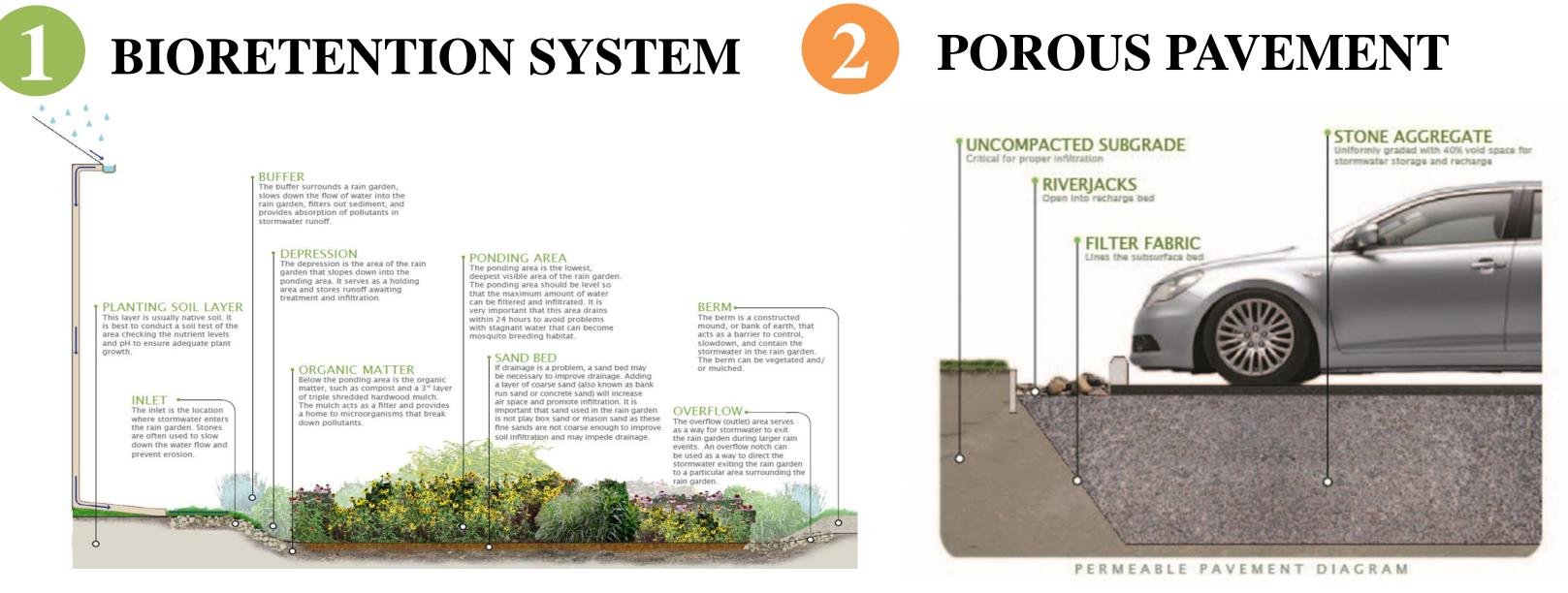
Examples of Impervious Cover Reduction Action Plan Projects Concept Plans and Detailed Green Infrastructure Information Sheets

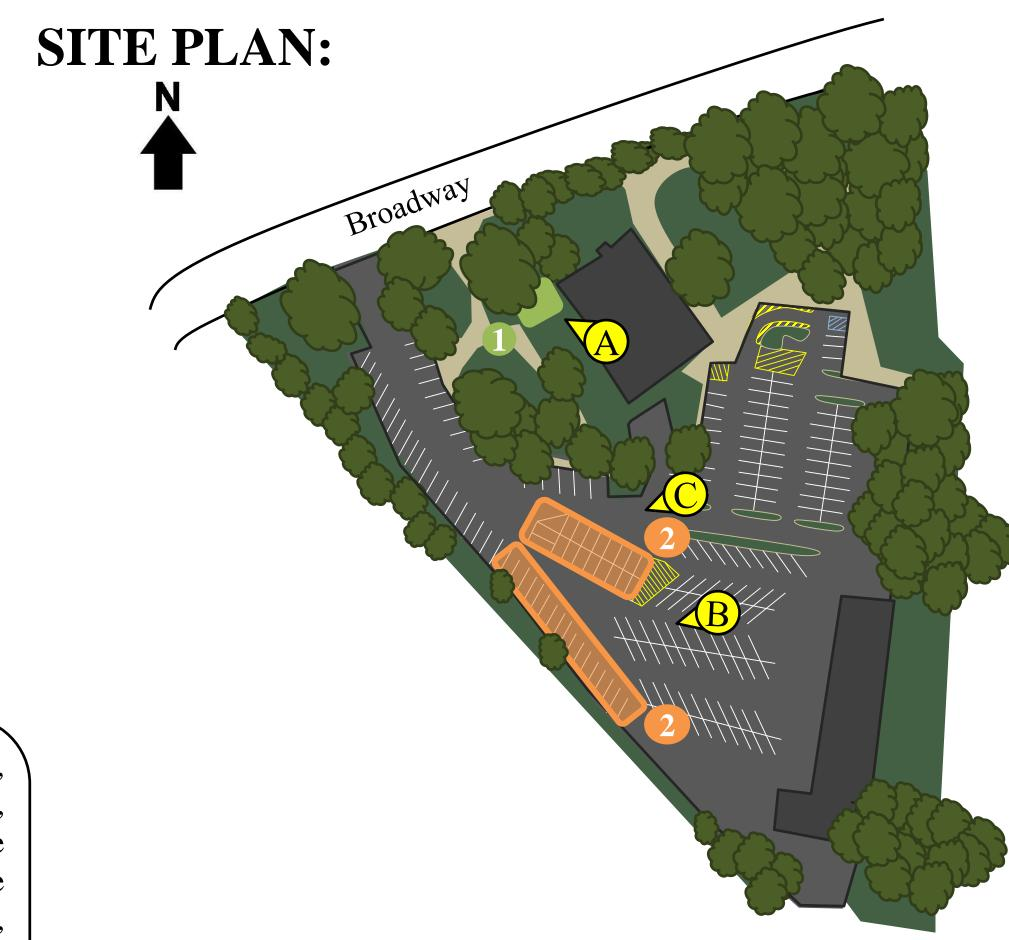
City of Long Branch Impervious Cover Assessment Municipal Building, 344 Broadway

PROJECT LOCATION:



- **BIORETENTION SYSTEMS:** Rooftop runoff from the northwest corner of the building, that is currently conveyed down a small hill and into a storm drain, can be captured, treated, and infiltrated into a cascading bioretention system, where the storm drain would serve as the overflow. Rain gardens can reduce sediment and nutrient loading to the local waterway while providing beautiful landscaping. The gardens also can provide habitat for birds, butterflies, and pollinators.
- **POROUS PAVEMENT:** Portions of the southwest parking lot can be converted to porous pavement. This can allow for infiltration of runoff from the parking lot that slopes towards these areas before entering the storm drain.



















RESTRICTIVE SOILS IN THIS REGION

- Site specific soil testing must be conducted.
- Green infrastructure in this area may require underdrain systems.

Municipal Building Green Infrastructure Information Sheet

-				
Location:	Municipality:			
344 Broadway	Long Branch City			
Long Branch, NJ 07740				
	Subwatershed:			
	Branchport Creek			
Green Infrastructure Description:	Targeted Pollutants:			
bioretention system (rain garden)	total nitrogen (TN), total phosphorus (TP), and			
porous pavement	total suspended solids (TSS) in surface runoff			
r · · · · · · · · · · · · · · · · · · ·	r (), i i i i i i i i i i i i i i i i i i			
Mitigation Opportunities:	Stormwater Captured and Treated Per Year:			
recharge potential: yes	rain garden: 8,989 gal.			
stormwater peak reduction potential: yes	porous pavement: 160,292 gal.			
TSS removal potential: yes	porous pavement. 100,292 gai.			
155 Temoval potential. yes				
Existing Conditions and Issues:				
8	on this site that contribute to stampuster much and			
	on this site that contribute to stormwater runoff and			
	inpoint directly to the sewer system, adding pressure			
on the sewer system and carrying with it pollutants from the rooftop.				
Proposed Solution(s):				
A bioretention system or rain garden could be in	stalled at the northwest edge of building to capture,			
A bioretention system or rain garden could be in treat, and infiltrate runoff. Downspouts along th	e building could be connected to this rain garden to			
A bioretention system or rain garden could be in treat, and infiltrate runoff. Downspouts along th allow for pollutant removal and groundwater rec	e building could be connected to this rain garden to harge. Furthermore, the large size of the parking lot			
A bioretention system or rain garden could be in treat, and infiltrate runoff. Downspouts along th allow for pollutant removal and groundwater rec causing a large amount of stormwater runoff. Co	e building could be connected to this rain garden to			
A bioretention system or rain garden could be in treat, and infiltrate runoff. Downspouts along th allow for pollutant removal and groundwater rec	e building could be connected to this rain garden to harge. Furthermore, the large size of the parking lot			
A bioretention system or rain garden could be in treat, and infiltrate runoff. Downspouts along th allow for pollutant removal and groundwater rec causing a large amount of stormwater runoff. Co	e building could be connected to this rain garden to harge. Furthermore, the large size of the parking lot			
A bioretention system or rain garden could be in treat, and infiltrate runoff. Downspouts along th allow for pollutant removal and groundwater rec causing a large amount of stormwater runoff. Co	e building could be connected to this rain garden to harge. Furthermore, the large size of the parking lot			
A bioretention system or rain garden could be in treat, and infiltrate runoff. Downspouts along th allow for pollutant removal and groundwater rec causing a large amount of stormwater runoff. Co	e building could be connected to this rain garden to harge. Furthermore, the large size of the parking lot			
A bioretention system or rain garden could be in treat, and infiltrate runoff. Downspouts along th allow for pollutant removal and groundwater rec causing a large amount of stormwater runoff. Co will help manage stormwater runoff on the site.	e building could be connected to this rain garden to harge. Furthermore, the large size of the parking lot			
A bioretention system or rain garden could be in treat, and infiltrate runoff. Downspouts along th allow for pollutant removal and groundwater rec causing a large amount of stormwater runoff. Co will help manage stormwater runoff on the site. Anticipated Benefits: A bioretention system is estimated to achieve a 3	e building could be connected to this rain garden to harge. Furthermore, the large size of the parking lot onverting certain parking spaces to porous pavement 60% removal rate for TN and a 60% removal rate for			
A bioretention system or rain garden could be in treat, and infiltrate runoff. Downspouts along th allow for pollutant removal and groundwater rec causing a large amount of stormwater runoff. Co will help manage stormwater runoff on the site. Anticipated Benefits: A bioretention system is estimated to achieve a 3 TP (NJDEP BMP Manual). TSS loadings may b	e building could be connected to this rain garden to harge. Furthermore, the large size of the parking lot onverting certain parking spaces to porous pavement 60% removal rate for TN and a 60% removal rate for be reduced by up to 90%. If the bioretention system			
A bioretention system or rain garden could be in treat, and infiltrate runoff. Downspouts along th allow for pollutant removal and groundwater rec causing a large amount of stormwater runoff. Co will help manage stormwater runoff on the site. Anticipated Benefits: A bioretention system is estimated to achieve a 3 TP (NJDEP BMP Manual). TSS loadings may b is designed to capture and infiltrate stormwater	e building could be connected to this rain garden to harge. Furthermore, the large size of the parking lot onverting certain parking spaces to porous pavement 60% removal rate for TN and a 60% removal rate for be reduced by up to 90%. If the bioretention system runoff from the 2-year design storm (3.3 inches of			
A bioretention system or rain garden could be in treat, and infiltrate runoff. Downspouts along th allow for pollutant removal and groundwater rec causing a large amount of stormwater runoff. Co will help manage stormwater runoff on the site. Anticipated Benefits: A bioretention system is estimated to achieve a 3 TP (NJDEP BMP Manual). TSS loadings may b is designed to capture and infiltrate stormwater rain over 24 hours), these systems will prevent	e building could be connected to this rain garden to harge. Furthermore, the large size of the parking lot onverting certain parking spaces to porous pavement 60% removal rate for TN and a 60% removal rate for be reduced by up to 90%. If the bioretention system runoff from the 2-year design storm (3.3 inches of approximately 95% of the TN, TP, and TSS from			
A bioretention system or rain garden could be in treat, and infiltrate runoff. Downspouts along th allow for pollutant removal and groundwater rec causing a large amount of stormwater runoff. Co will help manage stormwater runoff on the site. Anticipated Benefits: A bioretention system is estimated to achieve a 3 TP (NJDEP BMP Manual). TSS loadings may b is designed to capture and infiltrate stormwater rain over 24 hours), these systems will prevent flowing directly into local waterways. A bioreter	e building could be connected to this rain garden to harge. Furthermore, the large size of the parking lot onverting certain parking spaces to porous pavement 30% removal rate for TN and a 60% removal rate for be reduced by up to 90%. If the bioretention system runoff from the 2-year design storm (3.3 inches of approximately 95% of the TN, TP, and TSS from ention system would also provide ancillary benefits			
A bioretention system or rain garden could be in treat, and infiltrate runoff. Downspouts along th allow for pollutant removal and groundwater rec causing a large amount of stormwater runoff. Co will help manage stormwater runoff on the site. Anticipated Benefits: A bioretention system is estimated to achieve a 3 TP (NJDEP BMP Manual). TSS loadings may b is designed to capture and infiltrate stormwater rain over 24 hours), these systems will prevent flowing directly into local waterways. A biorete such as enhanced wildlife and aesthetic appeal to	e building could be connected to this rain garden to harge. Furthermore, the large size of the parking lot onverting certain parking spaces to porous pavement 60% removal rate for TN and a 60% removal rate for be reduced by up to 90%. If the bioretention system runoff from the 2-year design storm (3.3 inches of approximately 95% of the TN, TP, and TSS from ention system would also provide ancillary benefits o faculty and students. Porous pavement lot spaces			
A bioretention system or rain garden could be in treat, and infiltrate runoff. Downspouts along th allow for pollutant removal and groundwater rec causing a large amount of stormwater runoff. Co will help manage stormwater runoff on the site. Anticipated Benefits: A bioretention system is estimated to achieve a 3 TP (NJDEP BMP Manual). TSS loadings may b is designed to capture and infiltrate stormwater rain over 24 hours), these systems will prevent flowing directly into local waterways. A bioreten such as enhanced wildlife and aesthetic appeal to are estimated to achieve a 50% removal rate for	e building could be connected to this rain garden to harge. Furthermore, the large size of the parking lot onverting certain parking spaces to porous pavement 60% removal rate for TN and a 60% removal rate for be reduced by up to 90%. If the bioretention system runoff from the 2-year design storm (3.3 inches of approximately 95% of the TN, TP, and TSS from ention system would also provide ancillary benefits o faculty and students. Porous pavement lot spaces c TN and a 60% removal rate for TP (NJDEP BMP			
A bioretention system or rain garden could be in treat, and infiltrate runoff. Downspouts along th allow for pollutant removal and groundwater rec causing a large amount of stormwater runoff. Co will help manage stormwater runoff on the site. Anticipated Benefits: A bioretention system is estimated to achieve a 3 TP (NJDEP BMP Manual). TSS loadings may b is designed to capture and infiltrate stormwater rain over 24 hours), these systems will prevent flowing directly into local waterways. A biorete such as enhanced wildlife and aesthetic appeal t are estimated to achieve a 50% removal rate for Manual). TSS loadings may be reduced by up to	e building could be connected to this rain garden to harge. Furthermore, the large size of the parking lot onverting certain parking spaces to porous pavement 60% removal rate for TN and a 60% removal rate for be reduced by up to 90%. If the bioretention system runoff from the 2-year design storm (3.3 inches of approximately 95% of the TN, TP, and TSS from ention system would also provide ancillary benefits o faculty and students. Porous pavement lot spaces TN and a 60% removal rate for TP (NJDEP BMP to 80%. If the porous pavement parking spaces are			
A bioretention system or rain garden could be in treat, and infiltrate runoff. Downspouts along th allow for pollutant removal and groundwater rec causing a large amount of stormwater runoff. Co will help manage stormwater runoff on the site. Anticipated Benefits: A bioretention system is estimated to achieve a 3 TP (NJDEP BMP Manual). TSS loadings may b is designed to capture and infiltrate stormwater rain over 24 hours), these systems will prevent flowing directly into local waterways. A biorete such as enhanced wildlife and aesthetic appeal to are estimated to achieve a 50% removal rate for Manual). TSS loadings may be reduced by up to designed to capture and infiltrate stormwater run	e building could be connected to this rain garden to harge. Furthermore, the large size of the parking lot onverting certain parking spaces to porous pavement 60% removal rate for TN and a 60% removal rate for be reduced by up to 90%. If the bioretention system runoff from the 2-year design storm (3.3 inches of approximately 95% of the TN, TP, and TSS from ention system would also provide ancillary benefits o faculty and students. Porous pavement lot spaces TN and a 60% removal rate for TP (NJDEP BMP to 80%. If the porous pavement parking spaces are noff from the 2-year design storm (3.4 inches of rain			
A bioretention system or rain garden could be in treat, and infiltrate runoff. Downspouts along th allow for pollutant removal and groundwater rec causing a large amount of stormwater runoff. Co will help manage stormwater runoff on the site. Anticipated Benefits: A bioretention system is estimated to achieve a 3 TP (NJDEP BMP Manual). TSS loadings may b is designed to capture and infiltrate stormwater rain over 24 hours), these systems will prevent flowing directly into local waterways. A biorete such as enhanced wildlife and aesthetic appeal to are estimated to achieve a 50% removal rate for Manual). TSS loadings may be reduced by up to designed to capture and infiltrate stormwater run	e building could be connected to this rain garden to harge. Furthermore, the large size of the parking lot onverting certain parking spaces to porous pavement 60% removal rate for TN and a 60% removal rate for be reduced by up to 90%. If the bioretention system runoff from the 2-year design storm (3.3 inches of approximately 95% of the TN, TP, and TSS from ention system would also provide ancillary benefits o faculty and students. Porous pavement lot spaces TN and a 60% removal rate for TP (NJDEP BMP to 80%. If the porous pavement parking spaces are			

Municipal Building Green Infrastructure Information Sheet

Possible Funding Sources:

mitigation funds from local developers NJDEP grant programs like 319(h) and 604(b) Long Branch City home and school associations Boy Scouts, Girl Scouts, or service project

Partners/Stakeholders:

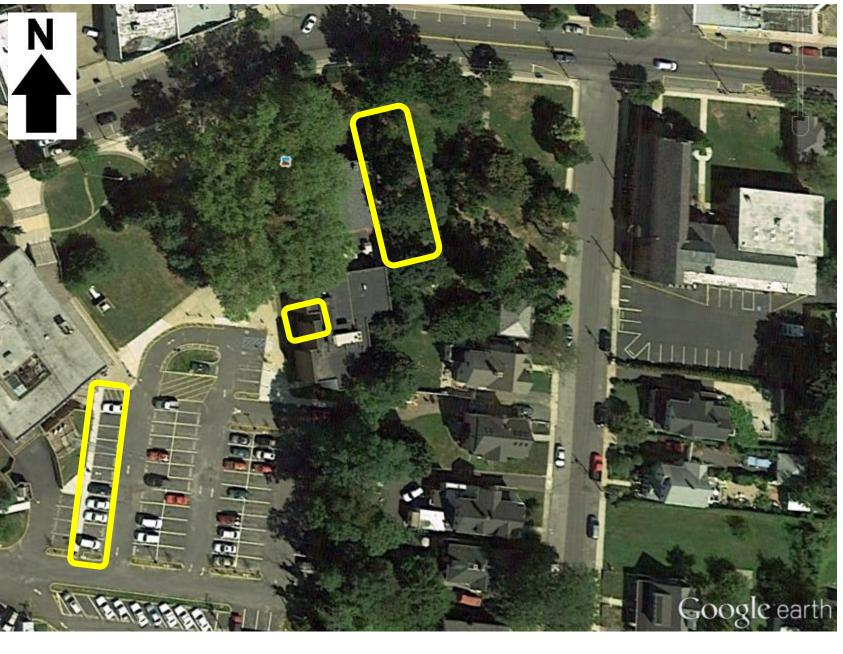
Long Branch City teachers, students, and parents Rutgers Cooperative Extension

Estimated Cost:

The rain garden would need to be approximately 86 square feet. At \$5 per square foot, the estimated cost of the rain garden is \$431. The retrofit of the parking lot with porous pavement near the center of the lot would need to be 745 square feet. At \$15 per square foot, the estimated cost of the parking lot is \$22,350. The retrofit of the parking lot with porous pavement near the back edge of the lot would need to be 821 square feet. At \$15 per square foot, the estimated cost of the parking lot is \$16,420. The total cost of the project would be approximately \$39,201.

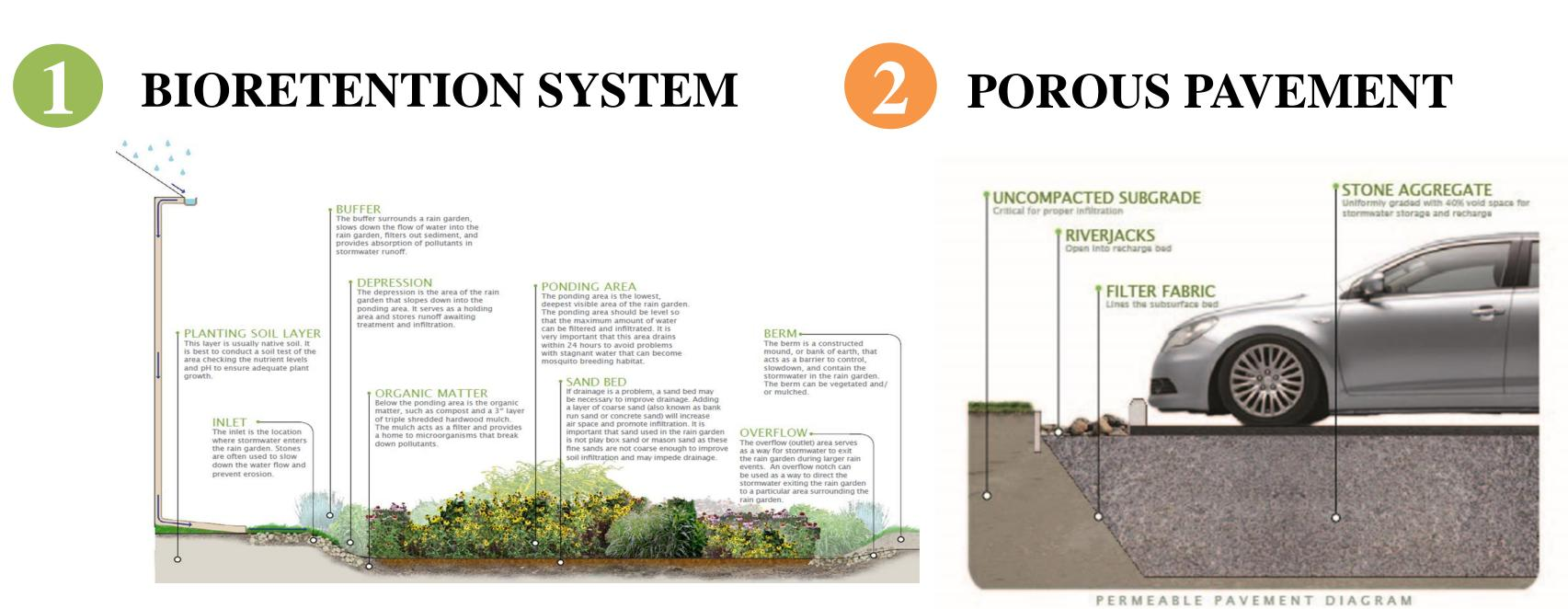
City of Long Branch Impervious Cover Assessment Long Branch Public Library, 328 Broadway

PROJECT LOCATION:



BIORETENTION SYSTEMS: A bioretention system can be installed on the northeast side of the library to intercept rooftop runoff where it can be treated and allowed to infiltrate. Another bioretention system near the southwest entrance of the building can be used to capture runoff from a portion of the roof too. The gardens can also provide habitat for birds, butterflies, and pollinators. POROUS PAVEMENT: A portion of the western section of the parking lot can be retrofitted to porous pavement to allow some of the runoff to infiltrate.

EDUCATIONAL PROGRAM: The RCE Water Resources Program's Stormwater Management in Your Backyard can be delivered at the Long Branch Public Library to educate local students and community members about stormwater management. Additionally, the students can help design and build some of the stormwater management systems.





EDUCATIONAL PROGRAM







RESTRICTIVE SOILS IN THIS REGION

- Site specific soil testing must be conducted.
- Green infrastructure in this area may require underdrain systems.

Long Branch Public Library Green Infrastructure Information Sheet

Location:	Municipality:				
328 Broadway	Long Branch City				
Long Branch, NJ 07740					
	Subwatershed:				
	Branchport Creek				
Green Infrastructure Description:	Targeted Pollutants:				
bioretention system (rain garden)	total nitrogen (TN), total phosphorus (TP), and				
porous pavement	total suspended solids (TSS) in surface runoff				
Stormwater Management in Your Schoolyard	1				
education program					
Mitigation Opportunities:	Stormwater Captured and Treated Per Year:				
recharge potential: yes	rain garden: 15,190 gal.				
stormwater peak reduction potential: yes	porous pavement: 22,855 gal.				
TSS removal potential: yes					
There are large amounts of impervious surfaces on this site that contribute to stormwater runoff and nonpoint source pollution. Runoff is carrying nonpoint source pollution such as sediments, nutrients, oil, and grease to local waterways. Multiple downspouts along the building are connected directly to the sewer system, adding pressure on the sewer system and carrying with it pollutants from the roof top.					
Proposed Solution(s): A bioretention system or rain garden could be installed at the northeast side of the library to capture, treat, and infiltrate runoff. Downspouts along the building could be connected to this rain garden to allow for pollutant removal and groundwater recharge. Another bioretention system near the southwest entrance of the building can be used to capture runoff from a portion of the building's roof. Furthermore, the large size of the parking lot causing a large amount of stormwater runoff. Converting certain parking spaces to porous pavement will not only help manage stormwater runoff on the site but will also help educate students on the importance of stormwater management. The Rutgers Cooperative Extension (RCE) Water Resources Program has a youth education program called <i>Stormwater Management in Your Schoolyard</i> that could also be used at this library.					
Anticipated Benefits: A bioretention system is estimated to achieve a 30% removal rate for TN and a 60% removal rate for TP (NJDEP BMP Manual). TSS loadings may be reduced by up to 90%. If the bioretention system is designed to capture and infiltrate stormwater runoff from the 2-year design storm (3.3 inches of rain over 24 hours), these systems will prevent approximately 95% of the TN, TP, and TSS from flowing directly into local waterways. A bioretention system would also provide ancillary benefits					

such as enhanced wildlife and aesthetic appeal to faculty and students. Porous pavement lot spaces are estimated to achieve a 50% removal rate for TN and a 60% removal rate for TP (NJDEP BMP Manual). TSS loadings may be reduced by up to 80%. If the porous pavement parking spaces are

designed to capture and infiltrate stormwater runoff from the 2-year design storm (3.4 inches of rain over 24 hours), these systems will prevent approximately 95% of the TN, TP, and TSS from flowing directly into local waterways.

Possible Funding Sources:

mitigation funds from local developers NJDEP grant programs like 319(h) and 604(b) Long Branch City home and school associations Boy Scouts, Girl Scouts, or service project

Partners/Stakeholders:


Long Branch City teachers, students, and parents Rutgers Cooperative Extension

Estimated Cost:

The rain garden near the southwest entrance of the rain garden would need to be approximately 50 square feet. At \$5 per square foot, the estimated cost of the rain garden is \$238. The rain garden near the northeast side of the library would need to be approximately 100 square feet. At \$5 per square foot, the estimated cost of the rain garden is \$491. The retrofit of the parking lot with porous pavement would need to be approximately 322 square feet. At \$15 per square foot, the estimated cost of the parking lot is \$4,830. The total cost of the project would be approximately \$5,559.


City of Long Branch Impervious Cover Assessment Long Branch Covenant Church, 355 Joline Avenue

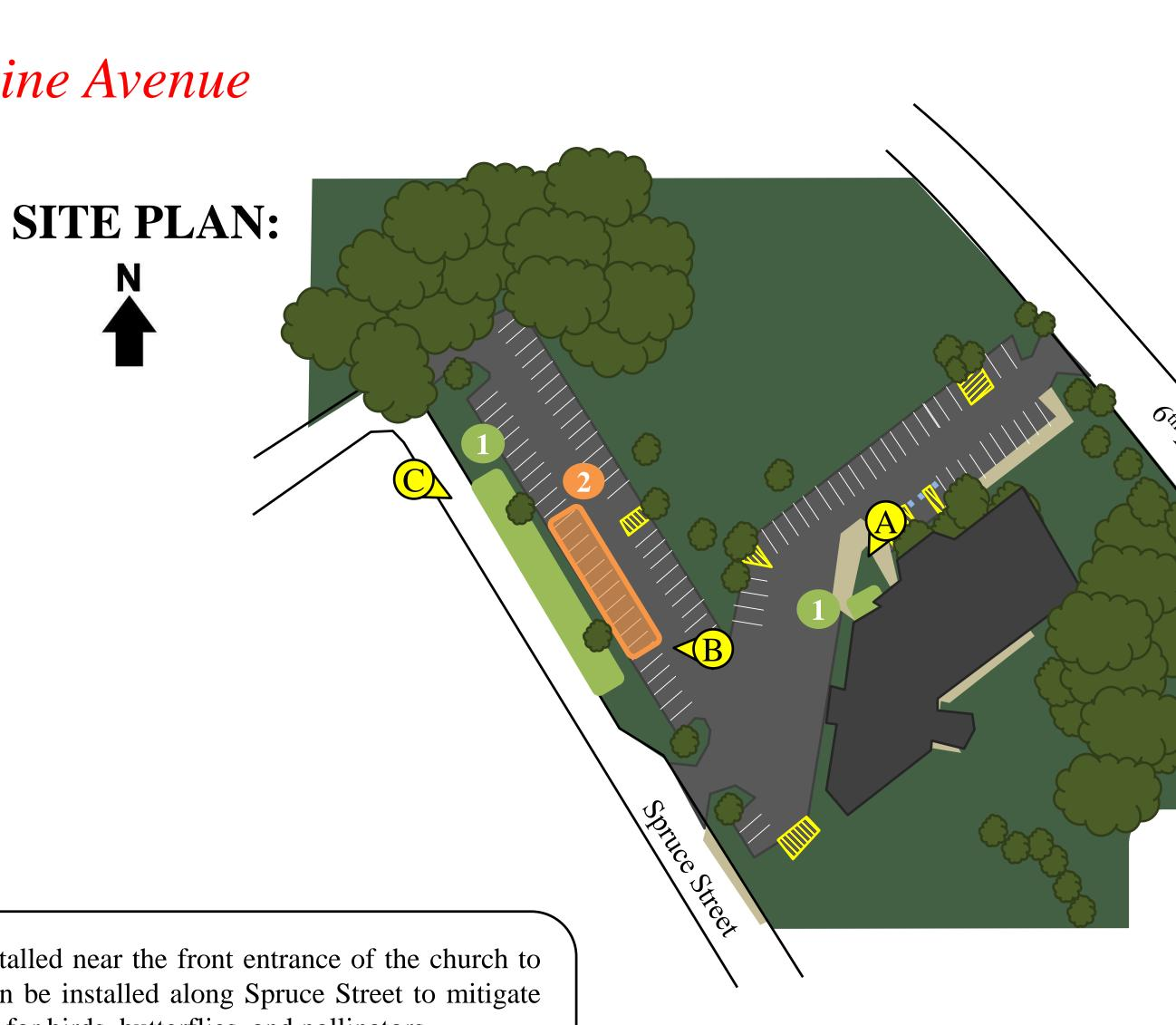
PROJECT LOCATION:



BIORETENTION SYSTEMS: A bioretention system can be installed near the front entrance of the church to intercept runoff from the rooftop. Another bioretention system can be installed along Spruce Street to mitigate erosion and sediment buildup. The gardens can also provide habitat for birds, butterflies, and pollinators.

POROUS PAVEMENT: A portion of the northwest parking lot can be retrofitted with porous pavement. Porous pavement can allow for the infiltration of runoff from a portion of the building and the surrounding paved areas, preventing the water from reaching local waterways.





EDUCATIONAL PROGRAM

















RESTRICTIVE SOILS IN THIS REGION

- Site specific soil testing must be conducted.
- Green infrastructure in this area may require underdrain systems.

Long Branch Covenant Church Green Infrastructure Information Sheet

Green minastructu	
Location: 355 Joline Avenue	Municipality: Long Branch
Long Branch, NJ 07740	Subwatershed: Branchport Creek
Green Infrastructure Description: bioretention system (rain garden) porous pavement Stormwater Management in Your Schoolyard education program	Targeted Pollutants: total nitrogen (TN), total phosphorus (TP), and total suspended solids (TSS) in surface runoff
Mitigation Opportunities: recharge potential: yes stormwater peak reduction potential: yes TSS removal potential: yes	Stormwater Captured and Treated Per Year: rain garden: 48,359 gal. porous pavement: 49,036 gal.
nonpoint source pollution. Runoff is carrying nor oil, and grease to local waterways. Multiple dow	on this site that contribute to stormwater runoff and apoint source pollution such as sediments, nutrients, nspouts along the building are connected directly to system and carrying with it pollutants from the roof
treat, and infiltrate runoff. Downspouts along the allow for pollutant removal and groundwater recl along Spruce Street to mitigate erosion and sed parking lot causing a large amount of stormwater pavement will not only help manage stormwater students and community members on the impo	alled near the front entrance of the church to capture, e building could be connected to this rain garden to harge Another bioretention system can be installed iment buildup. Furthermore, the large size of the runoff. Converting certain parking spaces to porous r runoff on the site but will also help educate local ortance of stormwater management. The Rutgers s Program has a youth education program called t could also be used at this covenant.
TP (NJDEP BMP Manual). TSS loadings may b is designed to capture and infiltrate stormwater rain over 24 hours), these systems will prevent flowing directly into local waterways. A biorete	0% removal rate for TN and a 60% removal rate for e reduced by up to 90%. If the bioretention system runoff from the 2-year design storm (3.3 inches of approximately 95% of the TN, TP, and TSS from ention system would also provide ancillary benefits o faculty and students. Porous pavement lot spaces

are estimated to achieve a 50% removal rate for TN and a 60% removal rate for TP (NJDEP BMP Manual). TSS loadings may be reduced by up to 80%. If the porous pavement parking spaces are

designed to capture and infiltrate stormwater runoff from the 2-year design storm (3.4 inches of rain over 24 hours), these systems will prevent approximately 95% of the TN, TP, and TSS from flowing directly into local waterways.

Possible Funding Sources:

mitigation funds from local developers NJDEP grant programs like 319(h) and 604(b) Long Branch City home and school associations Boy Scouts, Girl Scouts, or service project

Partners/Stakeholders:

Long Branch City teachers, students, and parents Rutgers Cooperative Extension

Estimated Cost:

The rain garden near the front entrance of the church would need to be approximately 90 square feet. At \$5 per square foot, the estimated cost of the rain garden is \$445. The rain garden off of Spruce Street would need to be approximately 375 square feet. At \$5 per square foot, the estimated cost of the rain garden is \$1,875. The retrofit of the parking lot with porous pavement would need to be approximately 385 square feet. At \$15 per square foot, the estimated cost of the parking lot is \$5,775. The total cost of the project would be approximately \$8,095.