



### **Draft**

# Impervious Cover Assessment for Tinton Falls Borough, Monmouth County, New Jersey

Prepared for Tinton Falls Borough by the Rutgers Cooperative Extension Water Resources Program

April 25, 2016



#### Introduction

Pervious and impervious are terms that are used to describe the ability or inability of water to flow through a surface. When rainfall hits a surface, it can soak into the surface or flow off the surface. Pervious surfaces are those which allow stormwater to readily soak into the soil and recharge groundwater. When rainfall drains from a surface, it is called "stormwater" runoff (Figure 1). An impervious surface can be any material that has been placed over soil that prevents water from soaking into the ground. Impervious surfaces include paved roadways, parking lots, sidewalks, and rooftops. As impervious areas increase, so does the volume of stormwater runoff.



Figure 1: Stormwater draining from a parking lot

New Jersey has many problems due to stormwater runoff, including:

- Pollution: According to the 2010 New Jersey Water Quality Assessment Report, 90% of
  the assessed waters in New Jersey are impaired, with urban-related stormwater runoff listed
  as the most probable source of impairment (USEPA, 2013). As stormwater flows over the
  ground, it picks up pollutants including animal waste, excess fertilizers, pesticides, and
  other toxic substances. These pollutants are then able to enter waterways.
- <u>Flooding</u>: Over the past decade, the state has seen an increase in flooding. Communities around the state have been affected by these floods. The amount of damage caused also has increased greatly with this trend, costing billions of dollars over this time span.

 <u>Erosion</u>: Increased stormwater runoff causes an increase in the velocity of flows in our waterways. The increased velocity after storm events erodes stream banks and shorelines, degrading water quality. This erosion can damage local roads and bridges and cause harm to wildlife.

The primary cause of the pollution, flooding, and erosion problems is the quantity of impervious surfaces draining directly to local waterways. New Jersey is one of the most developed states in the country. Currently, the state has the highest percent of impervious cover in the country at 12.1% of its total area (Nowak & Greenfield, 2012). Many of these impervious surfaces are directly connected to local waterways (i.e., every drop of rain that lands on these impervious surfaces ends up in a local river, lake, or bay without any chance of being treated or soaking into the ground). To repair our waterways, reduce flooding, and stop erosion, stormwater runoff from impervious surfaces has to be better managed. Surfaces need to be disconnected with green infrastructure to prevent stormwater runoff from flowing directly into New Jersey's waterways. Disconnection redirects runoff from paving and rooftops to pervious areas in the landscape.

Green infrastructure is an approach to stormwater management that is cost-effective, sustainable, and environmentally friendly. Green infrastructure projects capture, filter, absorb, and reuse stormwater to maintain or mimic natural systems and to treat runoff as a resource. As a general principal, green infrastructure practices use soil and vegetation to recycle stormwater runoff through infiltration and evapotranspiration. When used as components of a stormwater management system, green infrastructure practices such as bioretention, green roofs, porous pavement, rain gardens, and vegetated swales can produce a variety of environmental benefits. In addition to effectively retaining and infiltrating rainfall, these technologies can simultaneously help filter air pollutants, reduce energy demands, mitigate urban heat islands, and sequester carbon while also providing communities with aesthetic and natural resource benefits (USEPA, 2013).

The first step to reducing the impacts from impervious surfaces is to conduct an impervious cover assessment. This assessment can be completed on different scales: individual lot, municipality, or watershed. Impervious surfaces need to be identified for stormwater management. Once impervious surfaces have been identified, there are three steps to better manage these surfaces.

- 1. *Eliminate surfaces that are not necessary.* For example, a paved courtyard at a public school could be converted to a grassed area.
- 2. Reduce or convert impervious surfaces. There may be surfaces that are required to be hardened, such as roadways or parking lots, but could be made smaller and still be functional. A parking lot that has two-way car ways could be converted to one-way car ways. There also are permeable paving materials such as porous asphalt, pervious concrete, or permeable paving stones that could be substituted for impermeable paving materials (Figure 2).
- 3. *Disconnect impervious surfaces from flowing directly to local waterways.* There are many ways to capture, treat, and infiltrate stormwater runoff from impervious surfaces. Opportunities may exist to reuse this captured water.



Figure 2: Rapid infiltration of water through porous pavement is demonstrated at the USEPA Edison New Jersey test site

### **Tinton Falls Borough Impervious Cover Analysis**

Located in Monmouth County in central New Jersey, Tinton Falls Borough covers approximately 15.6 square miles. Figures 3 and 4 illustrate that Tinton Falls Borough is dominated by urban land uses. A total of 46.4% of the municipality's land use is classified as urban. Of the urban land in Tinton Falls Borough, low density residential is the dominant land use (Figure 5).

The literature suggests a link between impervious cover and stream ecosystem impairment starting at approximately 10% impervious surface cover (Schueler, 1994; Arnold and Gibbons, 1996; May et al., 1997). Impervious cover may be linked to the quality of lakes, reservoirs, estuaries, and aquifers (Caraco et al., 1998), and the amount of impervious cover in a watershed can be used to project the current and future quality of streams. Based on the scientific literature, Caraco et al. (1998) classified urbanizing streams into the following three categories: sensitive streams, impacted streams, and non-supporting streams. Sensitive steams typically have a watershed impervious surface cover from 0 - 10%. Impacted streams have a watershed impervious cover ranging from 11-25% and typically show clear signs of degradation from urbanization. Non-supporting streams have a watershed impervious cover of greater than 25%; at this high level of impervious cover, streams are simply conduits for stormwater flow and no longer support a diverse stream community.

The New Jersey Department of Environmental Protection's (NJDEP) 2007 land use/land cover geographical information system (GIS) data layer categorizes Tinton Falls Borough into many unique land use areas, assigning a percent impervious cover for each delineated area. These impervious cover values were used to estimate the impervious coverage for Tinton Falls Borough. Based upon the 2007 NJDEP land use/land cover data, approximately 16.8% of Tinton Falls Borough has impervious cover. This level of impervious cover suggests that the streams in Tinton Falls Borough are likely impacted streams.

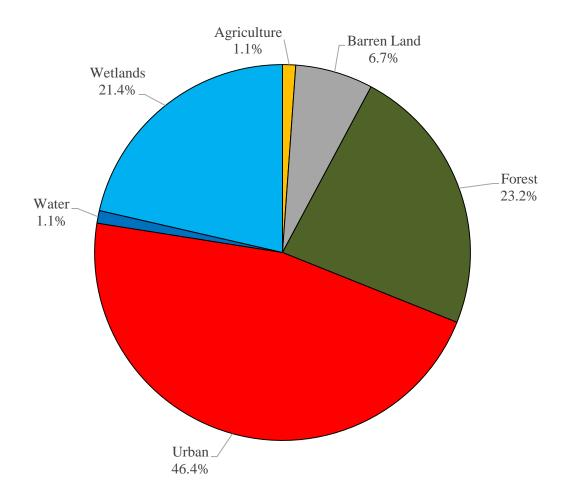


Figure 3: Pie chart illustrating the land use in Tinton Falls Borough

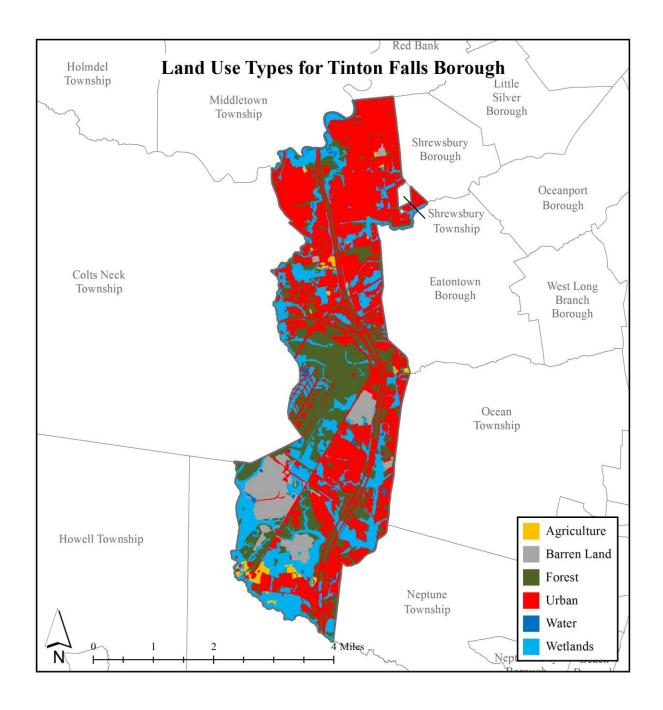


Figure 4: Map illustrating the land use in Tinton Falls Borough

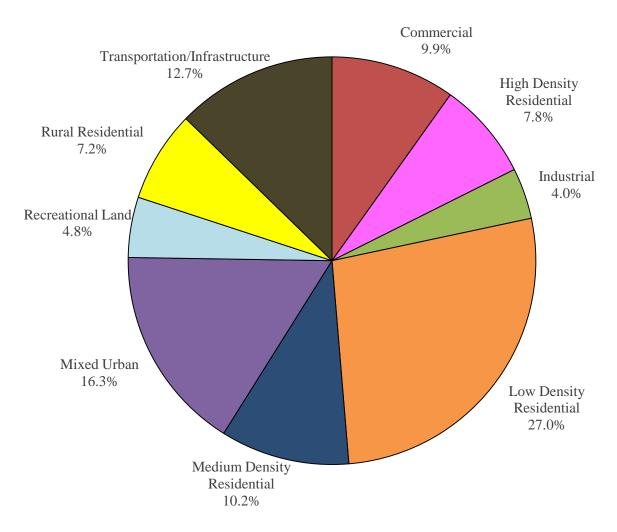


Figure 5: Pie chart illustrating the various types of urban land use in Tinton Falls Borough

Water resources are typically managed on a watershed/subwatershed basis; therefore an impervious cover analysis was performed for each subwatershed within Tinton Falls Borough (Table 1 and Figure 6). On a subwatershed basis, impervious cover ranges from 10.2% in the Pine Brook / Hockhockson Brook subwatershed to 78.9% in the Little Silver Creek / Town Neck Creek subwatershed. Evaluating impervious cover on a subwatershed basis allows the municipality to focus impervious cover reduction or disconnection efforts in the subwatersheds where frequent flooding occurs.

In developed landscapes, stormwater runoff from parking lots, driveways, sidewalks, and rooftops flows to drainage pipes that feed the sewer system. The cumulative effect of these impervious surfaces and thousands of connected downspouts reduces the amount of water that can infiltrate into soils and greatly increases the volume and rate of runoff that flows to waterways. Stormwater runoff volumes (specific to Tinton Falls Borough, Monmouth County) associated with impervious surfaces were calculated for the following storms: the New Jersey water quality design storm of 1.25 inches of rain, an annual rainfall of 44 inches, the 2-year design storm (3.4 inches of rain), the 10-year design storm (5.2 inches of rain), and the 100-year design storm (8.9 inches of rain). These runoff volumes are summarized in Table 2. A substantial amount of rainwater drains from impervious surfaces in Tinton Falls Borough .For example, if the stormwater runoff from one water quality storm (1.25 inches of rain) in the Whale Pond Brook Watershed was harvested and purified, it could supply water to 36 homes for one year<sup>1</sup>.

<sup>&</sup>lt;sup>1</sup> Assuming 300 gallons per day per home

Table 1: Impervious cover analysis by subwatershed for Tinton Falls Borough

Cubunatanahad	Total	Area	Land U	se Area	Water	r Area	Impe	rvious C	over
Subwatershed	(ac)	( <b>mi</b> <sup>2</sup> )	(ac)	(mi <sup>2</sup> )	(ac)	(mi <sup>2</sup> )	(ac)	( <b>mi</b> <sup>2</sup> )	(%)
Jumping Brook	1,755.4	2.74	1,736.4	2.71	19.0	0.03	376.5	0.59	21.7%
Little Silver Creek / Town Neck Creek	26.9	0.04	26.9	0.04	0.0	0.00	21.2	0.03	78.9%
Parkers Creek / Oceanport Creek	1,542.0	2.41	1,537.3	2.40	4.7	0.01	412.3	0.64	26.8%
Pine Brook / Hockhockson Brook	2,902.8	4.54	2,872.9	4.49	29.9	0.05	294.3	0.46	10.2%
Poricy Brook	782.8	1.22	759.3	1.19	23.5	0.04	180.6	0.28	23.8%
Shark River	2,492.1	3.89	2,463.6	3.85	28.5	0.04	262.1	0.41	10.6%
Whale Pond Brook	487.2	0.76	484.3	0.76	2.9	0.01	115.2	0.18	23.8%
Total	9,989.2	15.61	9,880.7	15.44	108.5	0.17	1,662.2	2.60	16.8%

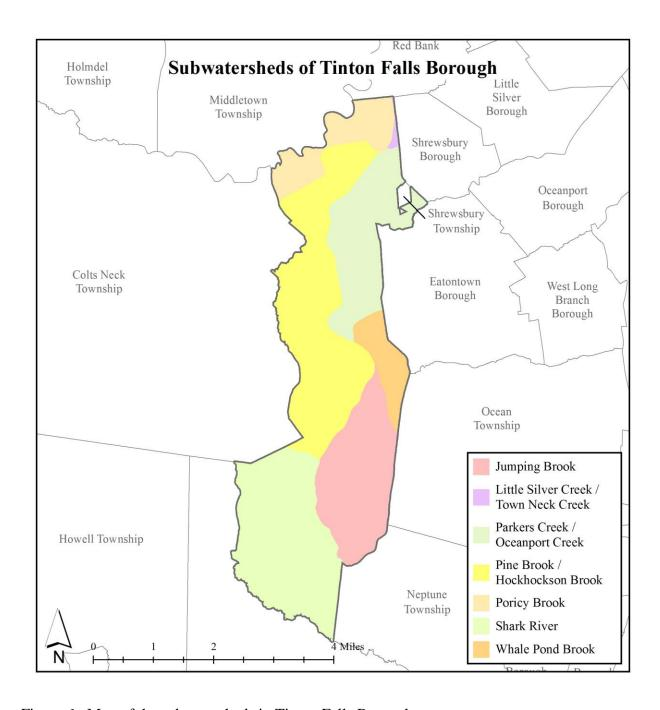


Figure 6: Map of the subwatersheds in Tinton Falls Borough

Table 2: Stormwater runoff volumes from impervious surfaces by subwatershed in Tinton Falls Borough

Subwatershed	Total Runoff Volume for the 1.25" NJ Water Quality Storm (Mgal)	Total Runoff Volume for the NJ Annual Rainfall of 44" (Mgal)	Total Runoff Volume for the 2-Year Design Storm (3.4") (Mgal)	Total Runoff Volume for the 10-Year Design Storm (5.2") (Mgal)	Total Runoff Volume for the 100-Year Design Storm (8.9") (Mgal)
Jumping Brook	12.8	449.8	34.8	53.2	91.0
Little Silver Creek / Town Neck Creek	0.7	25.3	2.0	3.0	5.1
Parkers Creek / Oceanport Creek	14.0	492.6	38.1	58.2	99.6
Pine Brook / Hockhockson Brook	10.0	351.6	27.2	41.6	71.1
Poricy Brook	6.1	215.8	16.7	25.5	43.6
Shark River	8.9	313.1	0.5	37.0	63.3
Whale Pond Brook	3.9	137.6	0.2	16.3	27.8
Totals	56.4	1,985.8	153.5	234.7	401.7

The next step is to set a reduction goal for impervious area in each subwatershed. Based upon the Rutgers Cooperative Extension (RCE) Water Resources Program's experience, a 10% reduction would be a reasonably achievable reduction for these subwatersheds in Tinton Falls Borough. While it may be difficult to eliminate paved areas or replace paved areas with permeable pavement, it is relatively easy to identify impervious surfaces that can be disconnected using green infrastructure practices. For all practical purposes, disconnecting an impervious surface from a storm sewer system or a water body is an "impervious area reduction." The RCE Water Resources Program recommends that all green infrastructure practices that are installed to disconnect impervious surfaces should be designed for the 2-year design storm (3.4 inches of rain over 24-hours). Although this results in management practices that are slightly over-designed by NJDEP standards, which require systems to be designed for the New Jersey water quality storm (1.25 inches of rain over 2-hours), these systems will be able to handle the increase in storm intensities that are expected to occur due to climate change. By designing these management practices for the 2-year design storm, these practices will be able to manage 95% of the annual rainfall volume. The recommended annual reductions in runoff volumes are shown in Table 3.

As previously mentioned, once impervious surfaces have been identified, the next steps for managing impervious surfaces are to 1) eliminate surfaces that are not necessary, 2) reduce or convert impervious surfaces to pervious surfaces, and 3) disconnect impervious surfaces from flowing directly to local waterways.

#### **Elimination of Impervious Surfaces**

One method to reduce impervious cover is to "depave." Depaving is the act of removing paved impervious surfaces and replacing them with pervious soil and vegetation that will allow for the infiltration of rainwater. Depaving leads to the re-creation of natural space that will help reduce flooding, increase wildlife habitat, and positively enhance water quality as well as beautify neighborhoods. Depaving also can bring communities together around a shared vision to work together to reconnect their neighborhood to the natural environment.

Table 3: Impervious cover reductions by subwatershed in Tinton Falls Borough

Subwatershed	Recommended Impervious Area Reduction (10%) (ac)	Annual Runoff Volume Reduction <sup>2</sup> (Mgal)
Jumping Brook	37.7	42.7
Little Silver Creek / Town Neck Creek	2.1	2.4
Parkers Creek / Oceanport Creek	41.2	46.8
Poricy Brook	18.1	20.5
Shark River	26.2	29.7
Whale Pond Brook	11.5	13.1
Totals	166.2	188.7


<sup>&</sup>lt;sup>2</sup> Annual Runoff Volume Reduction =

Acres of IC x 43,560 ft²/ac x 44 in x (1 ft/12 in) x 0.95 x (7.48 gal/ft³) x (1 Mgal/1,000,000 gal) All BMPs should be designed to capture the first 3.4 inches of rain from each storm. This would allow the BMP to capture 95% of the annual rainfall of 44 inches.

### **Pervious Pavement**

There are four different types of permeable pavement systems that are commonly being used throughout the country to reduce the environmental impacts from impervious surfaces. These surfaces include pervious concrete, porous asphalt, interlocking concrete pavers, and grid pavers.

"Permeable pavement is a stormwater drainage system that allows rainwater and runoff to move through the pavement's surface to a storage layer below, with the water eventually seeping into the underlying soil. Permeable pavement is beneficial to the environment because it can reduce stormwater volume, treat stormwater water quality, replenish the groundwater supply, and lower air temperatures on hot days (Rowe, 2012)."



Permeable surfaces: (A) pervious concrete, (B) porous asphalt, (C) interlocking concrete pavers, (D) grid pavers (Rowe, 2012)

Pervious concrete and porous asphalt are the most common of the permeable surfaces. They are similar to regular concrete and asphalt but without the fine materials. This allows water to quickly pass through the material into an underlying layered system of stone that holds the water allowing it to infiltrate into the underlying uncompacted soil.

### **Impervious Cover Disconnection Practices**

By redirecting runoff from paving and rooftops to pervious areas in the landscape, the amount of directly connected impervious area in a drainage area can be greatly reduced. There are many cost-effective ways to disconnect impervious surfaces from local waterways.

• <u>Simple Disconnection</u>: This is the easiest and least costly method to reduce stormwater runoff for smaller storm events. Instead of piping rooftop runoff to the street where it enters the catch basin and is piped to the river, the rooftop runoff is released onto a grassed

area to allow the water to be filtered by the grass and soak into the ground. A healthy lawn typically can absorb the first one to two inches of stormwater runoff from a rooftop. Simple disconnection also can be used to manage stormwater runoff from paved areas. Designing a parking lot or driveway to drain onto a grassed area, instead of the street, can dramatically reduce pollution and runoff volumes.

• Rain Gardens: Stormwater can be diverted into shallow landscaped depressed areas (i.e., rain gardens) where the vegetation filters the water, and it is allowed to soak into the ground. Rain gardens, also known as bioretention systems, come in all shapes and sizes and can be designed to disconnect a variety of impervious surfaces (Figure 7).



Figure 7: Rain garden outside the RCE of Gloucester County office which was designed to disconnect rooftop runoff from the local storm sewer system

• Rainwater Harvesting: Rainwater harvesting includes the use of rain barrels and cisterns (Figures 8a and 8b). These can be placed below downspouts to collect rooftop runoff. The collected water has a variety of uses including watering plants and washing cars. This practice also helps cut down on the use of potable water for nondrinking purposes. It is important to divert the overflow from the rainwater harvesting system to a pervious area.



Figure 8a: Rain barrel used to disconnect a downspout with the overflow going to a flower bed



Figure 8b: A 5,000 gallon cistern used to disconnect the rooftop of the Department of Public Works in Clark Township to harvest rainwater for nonprofit car wash events

### **Examples of Opportunities in Tinton Falls Borough**

To address the impact of stormwater runoff from impervious surfaces, the next step is to identify opportunities in the municipality for eliminating, reducing, or disconnecting directly connected impervious surfaces. To accomplish this task, an impervious cover reduction action plan should be prepared. Aerial photographs are used to identify sites with impervious surfaces in the municipality that may be suitable for inclusion in the action plan. After sites are identified, site visits are conducted to photo-document all opportunities and evaluate the feasibility of eliminating, reducing or disconnecting directly connected impervious surfaces. A brief description of each site discussing the existing conditions and recommendations for treatment of the impervious surfaces is developed. After a number of sites have been selected for inclusion in the action plan, concept plans and detailed green infrastructure information sheets are prepared for a selection of representative sites.

For Tinton Falls Borough, three sites have been included in this assessment. Examples of concept plans and detailed green infrastructure information sheets are provided in Appendix A. The detailed green infrastructure information sheets describe existing conditions and issues, proposed solutions, anticipated benefits, possible funding sources, potential partners and stakeholders, and estimated costs. Additionally, each project has been classified as a mitigation opportunity for recharge potential, total suspended solids removal, and stormwater peak reduction. Finally, these detailed green infrastructure information sheets provide an estimate of gallons of stormwater captured and treated per year by each proposed green infrastructure practice. The concept plans provide an aerial photograph of the site and details of the proposed green infrastructure practices.

### **Conclusions**

Tinton Falls Borough can reduce flooding and improve its waterways by better managing stormwater runoff from impervious surfaces. This impervious cover assessment is the first step toward better managing stormwater runoff. The next step is to develop an action plan to eliminate, reduce, or disconnect impervious surfaces where possible and practical. Many of the highly effective disconnection practices are inexpensive. The entire community can be engaged in implementing these disconnection practices.

### **References**

Arnold, C.L. Jr. and C.J. Gibbons. 1996. Impervious Surface Coverage The Emergence of a Key Environmental Indicator. *Journal of the American Planning Association* 62(2): 243-258.

Caraco, D., R. Claytor, P. Hinkle, H. Kwon, T. Schueler, C. Swann, S. Vysotsky, and J. Zielinski. 1998. Rapid Watershed Planning Handbook. A Comprehensive Guide for Managing Urbanizing Watersheds. Prepared by Center For Watershed Protection, Ellicott City, MD. Prepared for U.S. Environmental Protection Agency, Office of Wetlands, Oceans and Watersheds and Region V. October 1998.

May, C.W., R.R. Horner, J.R. Karr, B.W. Mar, E.G. Welch. 1997. Effects of Urbanization on Small Streams in the Puget Sound Lowland Ecoregion. *Watershed Protection Techniques* 2(4): 483-493.

Nowak, D. J., and E. J. Greenfield, 2012. Trees and Impervious Cover in the United States. *Landscape and Urban Planning* 107 (2012): 21-30. http://www.nrs.fs.fed.us/pubs/jrnl/2012/nrs\_2012\_nowak\_002.pdf

Rowe, A., 2012. Green Infrastructure Practices: An Introduction to Permeable Pavement. Rutgers NJAES Cooperative Extension, FS1177, pp. 4. http://njaes.rutgers.edu/pubs/publication.asp?pid=FS1177

Schueler, T. 1994. The Importance of Imperviousness. *Watershed Protection Techniques* 1(3): 100-111.

United States Environmental Protection Agency (USEPA), 2013. Watershed Assessment, Tracking, and Environmental Results, New Jersey Water Quality Assessment Report. <a href="http://ofmpub.epa.gov/waters10/attains\_state.control?p\_state=NJ">http://ofmpub.epa.gov/waters10/attains\_state.control?p\_state=NJ</a>

### Appendix A

**Examples of Impervious Cover Reduction Action Plan Projects Concept Plans and Detailed Green Infrastructure Information Sheets** 

## Tinton Falls Borough

Impervious Cover Assessment

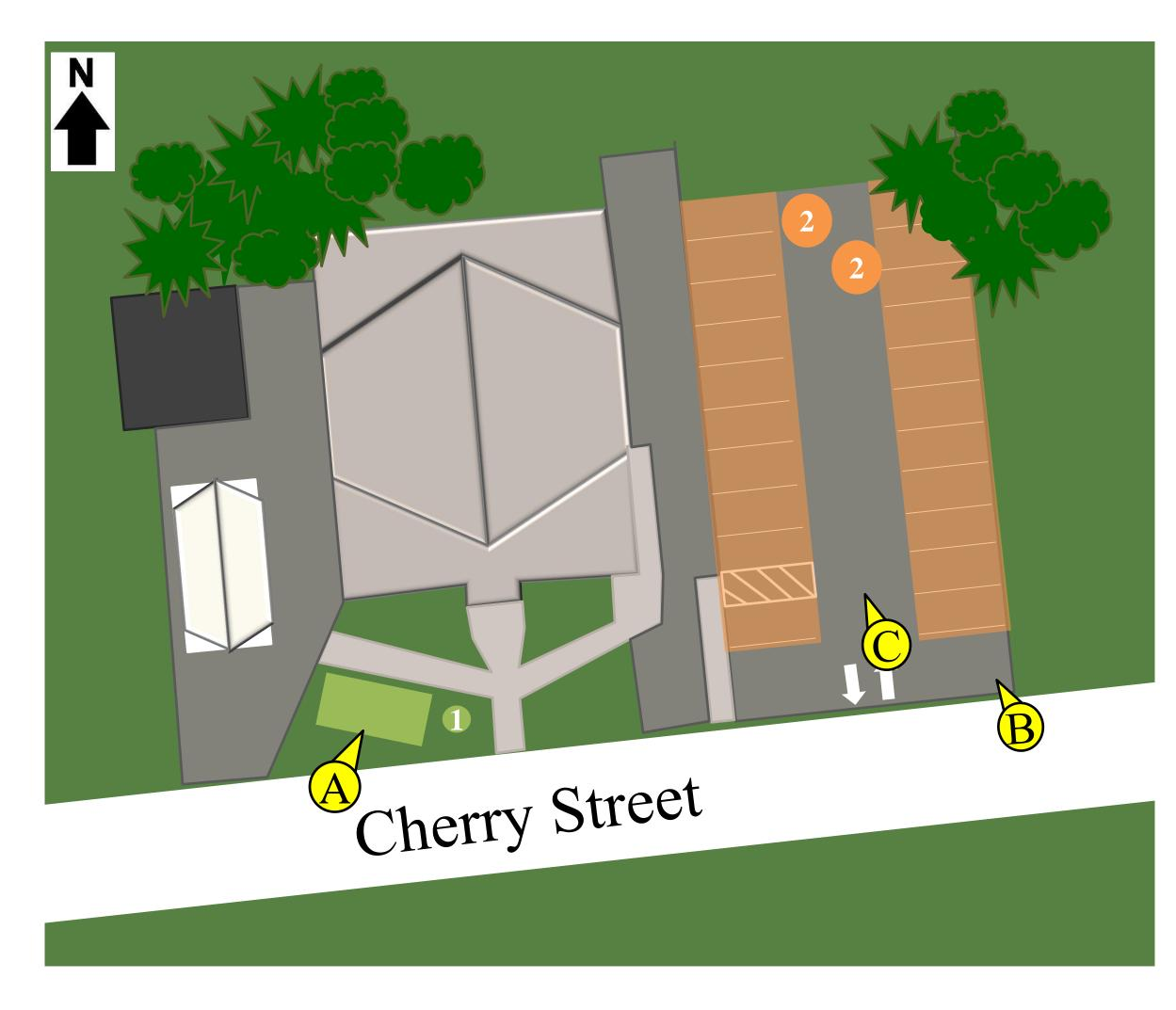
Emmanuel Baptist Church, 61 Cherry Street

### PROJECT LOCATION:



- BIORETENTION SYSTEMS: A bioretention system can be installed in front of the church to capture, treat, and infiltrate runoff from the rooftop and adjacent pavements. The bioretention system can also provide habitat for birds, butterflies, and pollinators.
- POROUS PAVEMENT: Parking spaces can be replaced with porous pavement. This can allow runoff from the parking lot to infiltrate and promote groundwater recharge.

### SITE PLAN:





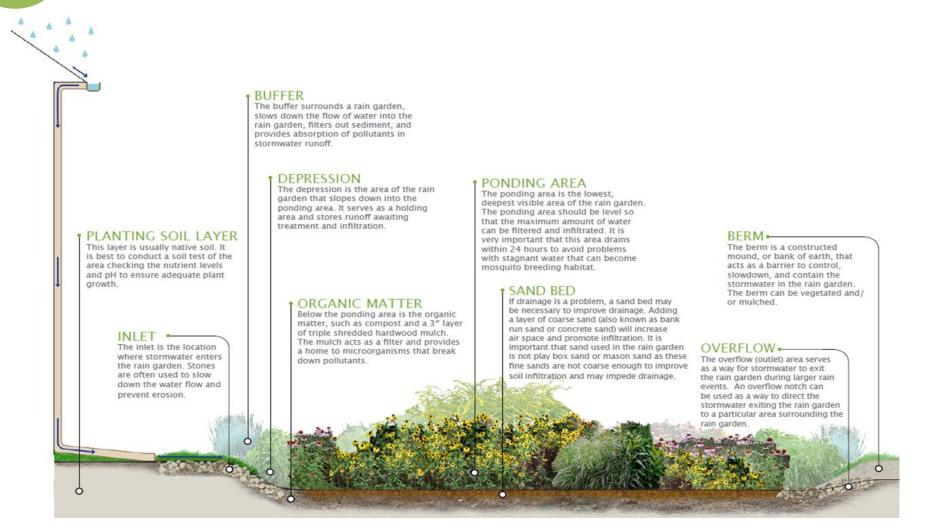






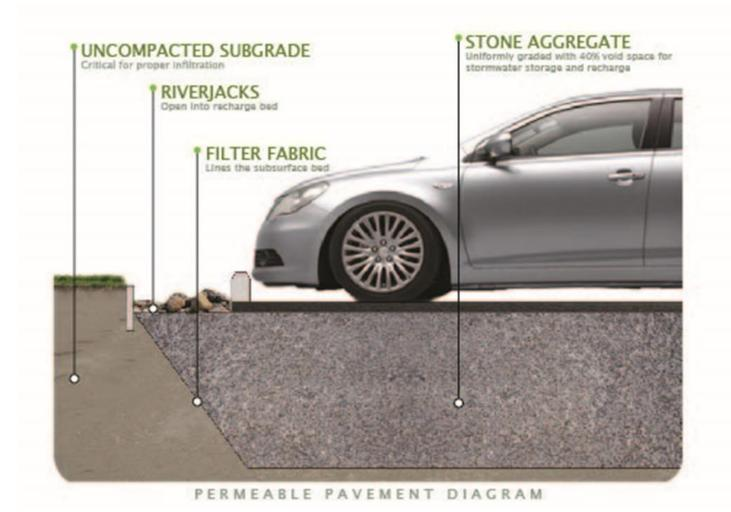


# 1 BIORETENTION SYSTEM





## POROUS PAVEMENT



# RESTRICTIVE SOILS IN THIS REGION

- Site specific soil testing must be conducted.
- Green infrastructure in this area may require underdrain systems.



### Emmanuel Baptist Church Green Infrastructure Information Sheet

Location: 61 Cherry Street, Tinton Falls, NJ 07724	Municipality: Borough of Tinton Falls
	Subwatershed: Parkers Creek / Oceanport Creek
Green Infrastructure Description: bioretention system (rain garden) porous pavement	Targeted Pollutants: total nitrogen (TN), total phosphorus (TP), total suspended solids (TSS) in surface runoff
Mitigation Opportunities: recharge potential: yes stormwater peak reduction potential: yes total suspended solids removal potential: yes	Stormwater Captured and Treated Per Year: bioretention system: 33,273 gal. porous pavement: 178,531gal.

### **Existing Conditions and Issues:**

There is an existing disconnected downspout in the front of the church that flows directly on the sidewalk and grass which is causing erosion. On the southeast side of the building all the downspouts are connected into one pipe that drains onto the driveway. This is a significant area of impervious surfaces that contribute to stormwater runoff volumes and nonpoint source pollution to nearby waterways.

### **Proposed Solution(s):**

A rain garden can be installed in the front of the church to capture, treat, and infiltrate roof runoff. The parking spots at the church can be replaced using porous pavement to capture and infiltrate stormwater runoff.

### **Anticipated Benefits:**

Since the bioretention system would be designed to capture, treat, and infiltrate the entire 2-year design storm (3.4 inches of rain over 24 hours), the system is estimated to achieve a 95% pollutant load reduction for TN, TP, and TSS. A bioretention system would also provide ancillary benefits, such as enhanced wildlife and aesthetic appeal to the local residents of Tinton Falls. Rutgers Cooperative Extension could additionally present the *Stormwater Management in Your Schoolyard* program to students and include them in bioretention system planting efforts to enhance the program. This may also be used as a demonstration project for Tinton Falls Public Works staff to launch educational programming. Porous pavement allows stormwater to infiltrate though to soil layers which will promote groundwater recharge as well as intercept and filter stormwater runoff. The porous pavement system will achieve the same level of pollutant load reduction for TN, TP and TSS as the bioretention system.

### **Possible Funding Sources:**

mitigation funds from local developers NJDEP grant programs Borough of Tinton Falls Local social and community groups

### Emmanuel Baptist Church Green Infrastructure Information Sheet

### Partners/Stakeholders:

Borough of Tinton Falls local community groups residents and parishioners Rutgers Cooperative Extension

### **Estimated Cost:**

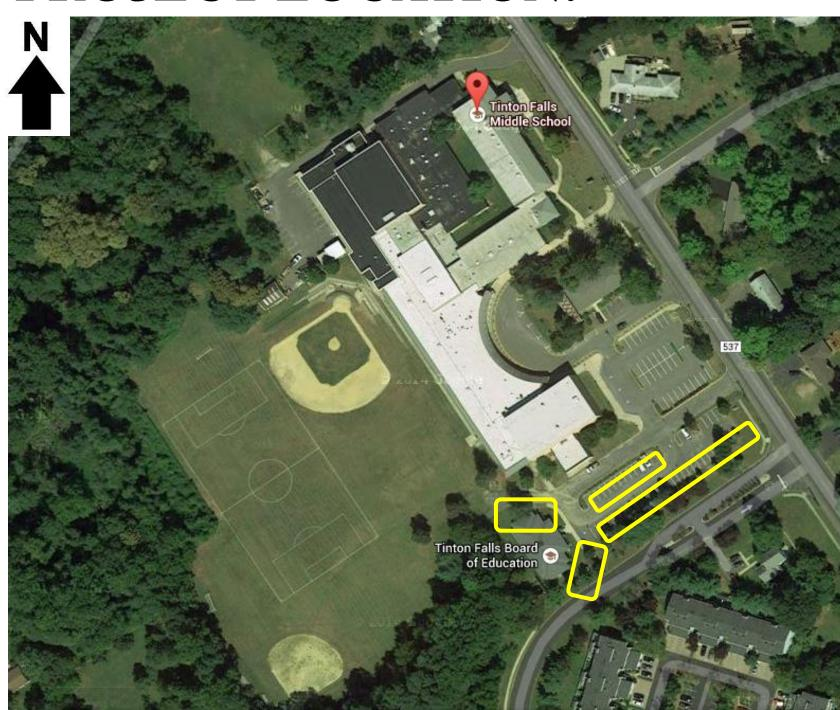
The rain garden would need to be approximately 320 square feet. At \$5 per square foot, the estimated cost of the rain garden is \$1,600. The porous asphalt would cover 4,670 square feet and have a 0.5 foot stone reservoir under the surface. At \$15 per square foot, the cost of the porous asphalt system would be \$70,050. The total cost of the project will thus be approximately \$71,650.

## Tinton Falls Borough

## Impervious Cover Assessment


Tinton Falls Middle School, 674 Tinton Avenue

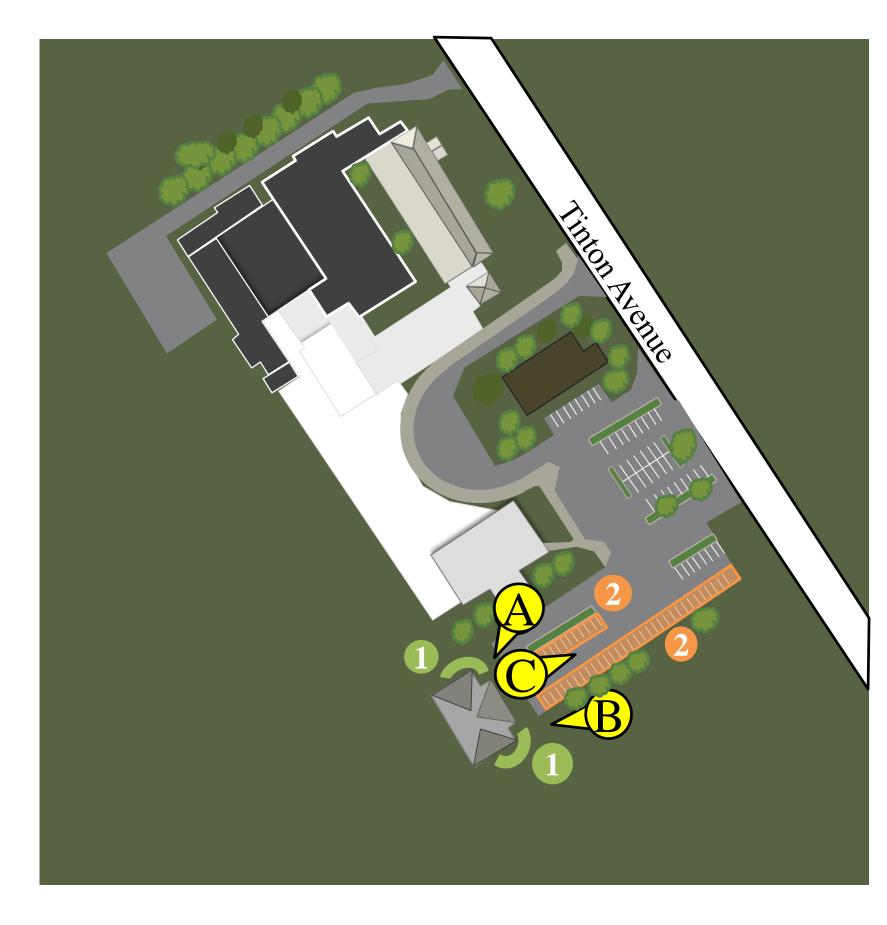
### PROJECT LOCATION:



- BIORETENTION SYSTEMS: Rooftop runoff from the building can be captured, treated, and infiltrated into a bioretention system. Bioretention systems can reduce sediment and nutrient loading to the local waterway while providing beautiful landscaping. The rain garden can also provide educational opportunities.
- POROUS PAVEMENT: A section of the parking lot located southeast of the school can be converted to porous pavement. This can allow for infiltration of runoff from the lot and the rooftop that drains toward the area through downspouts.

### SITE PLAN:










RUTGERS

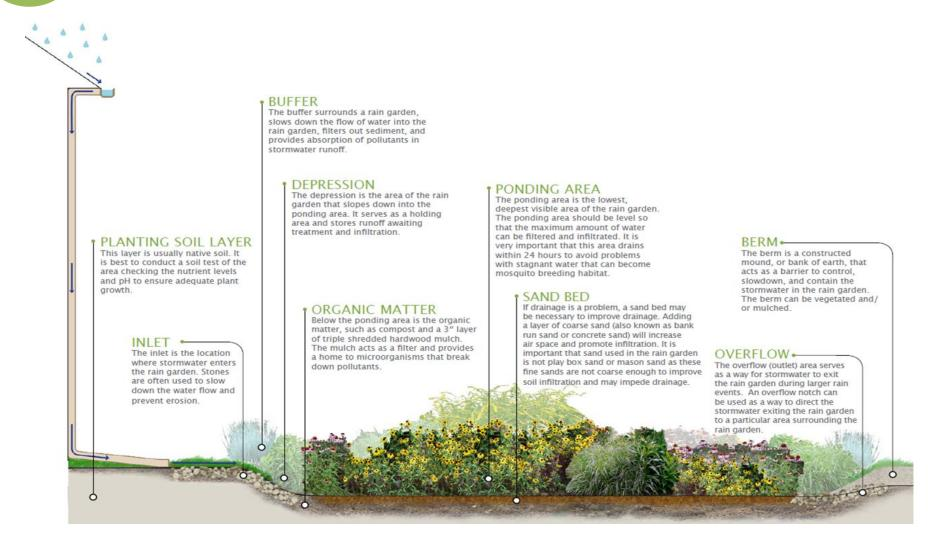




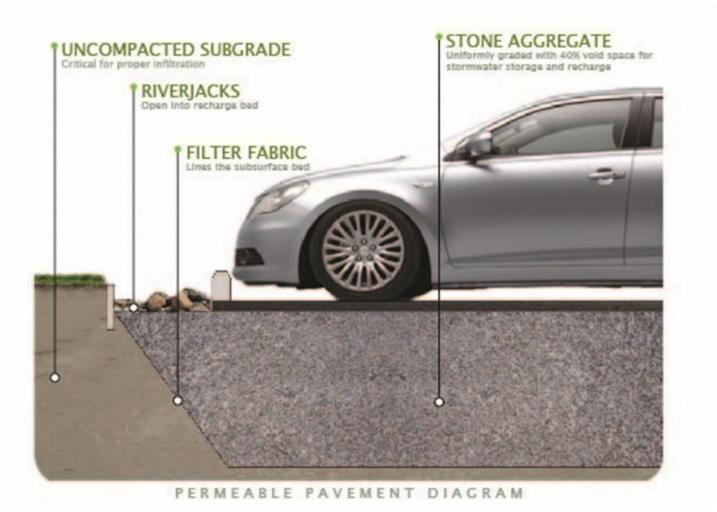




# 1 BIORETENTION SYSTEM



# POROUS PAVEMENT



### Tinton Falls Middle School Green Infrastructure Information Sheet

Location: 674 Tinton Avenue, Tinton Falls, NJ 07724	Municipality: Borough of Tinton Falls
	Subwatershed: Parkers Creek / Oceanport Creek
Green Infrastructure Description: bioretention system (rain garden) porous pavement	Targeted Pollutants: total nitrogen (TN), total phosphorus (TP), total suspended solids (TSS) in surface runoff
Mitigation Opportunities: recharge potential: yes stormwater peak reduction potential: yes total suspended solids removal potential: yes	Stormwater Captured and Treated Per Year: bioretention system #1: 65,555 gal. bioretention system #2: 65,555 gal. porous pavement: 631,270 gal.

### **Existing Conditions and Issues:**

At the time of the assessment the asphalt was in poor condition with signs of erosion. The runoff from the street and parking lot appears to travel west across the lot and towards the school. The Tinton Falls Board of Education building is also located at this site, and has six disconnected downspouts around the perimeter of the building that drain into the parking lot. These downspouts seem to be causing visible signs of erosion.

### **Proposed Solution(s):**

Parking spots can be made porous to capture and infiltrate runoff generated by the building, parking lot and street. Two rain gardens can be installed to capture, treat, and infiltrate runoff from the downspouts at the Board of Education building.

### **Anticipated Benefits:**

Since the bioretention systems would be designed to capture, treat, and infiltrate the entire 2-year design storm (3.3 inches of rain over 24 hours), these systems are estimated to achieve a 95% pollutant load reduction for TN, TP, and TSS. A bioretention system would also provide ancillary benefits, such as enhanced wildlife and aesthetic appeal to the local residents of Tinton Falls. Rutgers Cooperative Extension could additionally present the *Stormwater Management in Your Schoolyard* program to students and include them in bioretention system planting efforts to enhance the program. Porous pavement allows stormwater to penetrate though to soil layers which will promote groundwater recharge as well as intercept and filter stormwater runoff. The porous pavement system will achieve the same level of pollutant load reduction for TN, TP and TSS as the bioretention system.

### **Possible Funding Sources:**

mitigation funds from local developers NJDEP grant programs Borough of Tinton Falls Local social and community groups

### Tinton Falls Middle School Green Infrastructure Information Sheet

### Partners/Stakeholders:

Borough of Tinton Falls local community groups students and parents Rutgers Cooperative Extension

#### **Estimated Cost:**

Rain garden #1 would need to be approximately 630 square feet. At \$5 per square foot, the estimated cost is \$3,150. Rain garden #2 would need to be approximately 630 square feet. At \$5 per square foot, the estimated cost is \$3,150. The porous asphalt would cover 8,490 square feet and have a one foot stone reservoir under the surface. At \$20 per square foot, the cost of the porous asphalt system would be \$169,800. The total cost of the project will thus be approximately \$176,100.

## Tinton Falls Borough

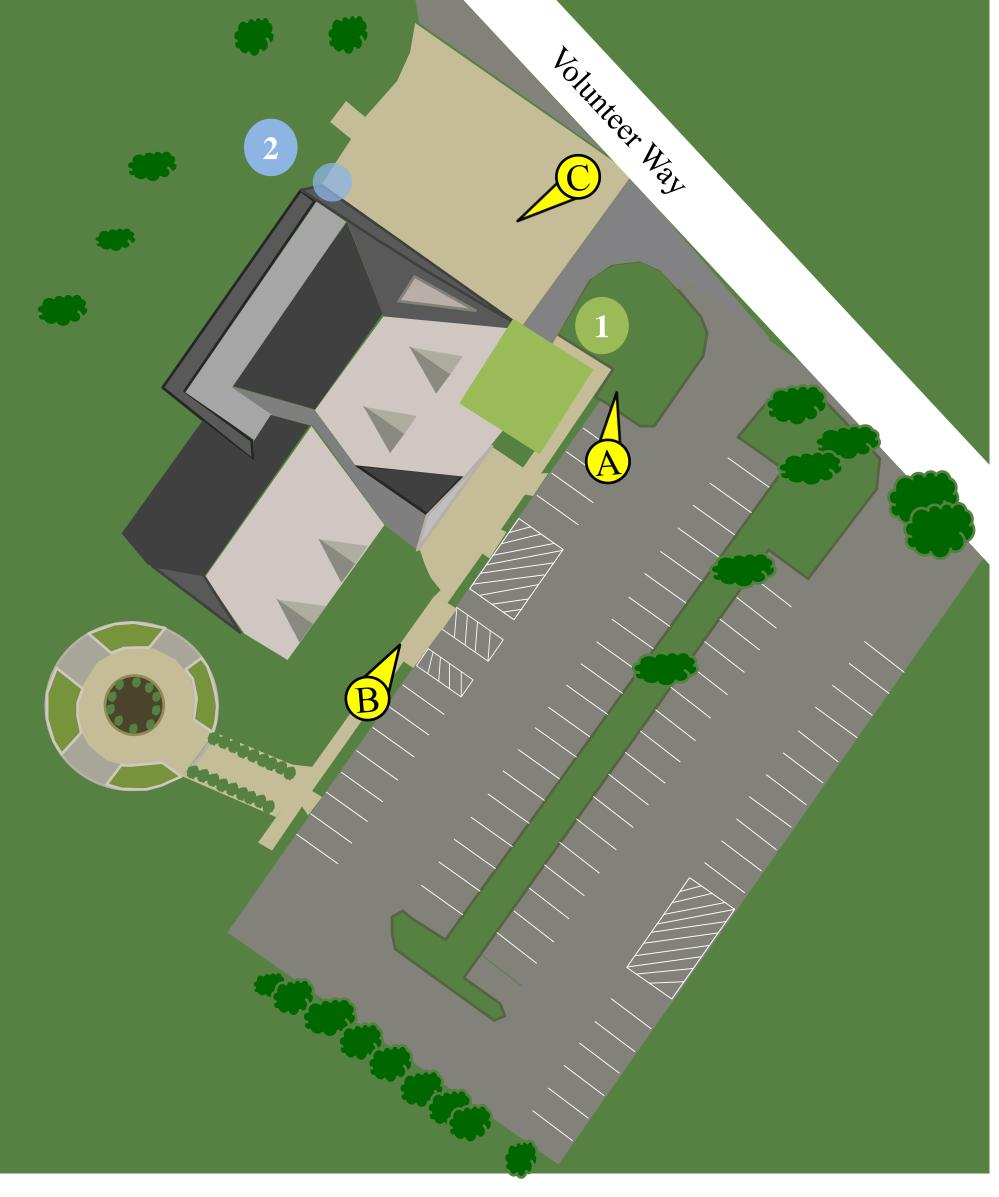
Impervious Cover Assessment

Wayside Fire Company, Station 36-2, 2 Volunteer Way


### PROJECT LOCATION:



- BIORETENTION SYSTEMS: A bioretention system can be installed off the northeast side of the building to intercept runoff where it can be treated and allowed to infiltrate. The rain garden can also provide habitat for birds, butterflies, and pollinators.
- RAINWATER HARVESTING SYSTEMS: A cistern can capture a portion of the runoff from the building's rooftop. Harvesting the runoff will allow the stormwater to be used for washing emergency vehicles.
















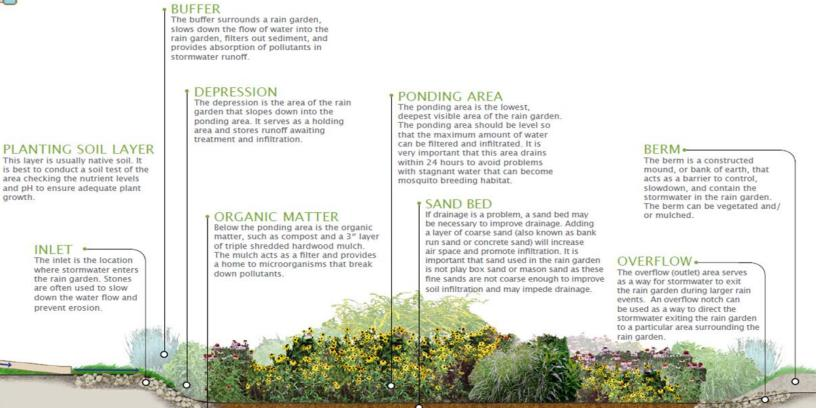












# RAINWATER HARVESTING SYSTEM





### RESTRICTIVE SOILS IN THIS **REGION**

- Site specific soil testing must be conducted.
- Green infrastructure in this area may require underdrain systems.

### Wayside Fire Company, Station 36-2 Green Infrastructure Information Sheet

Location: 2 Volunteer Way Tinton Falls, NJ 07753	Municipality: Borough of Tinton Falls
	Subwatershed: Parkers Creek / Oceanport Creek
Green Infrastructure Description: bioretention system (rain garden) porous pavement rain harvesting system (rain barrel/cistern)	Targeted Pollutants: total nitrogen (TN), total phosphorus (TP), total suspended solids (TSS) in surface runoff
Mitigation Opportunities: recharge potential: yes stormwater peak reduction potential: yes total suspended solids removal potential: yes	Stormwater Captured and Treated Per Year: bioretention system: 41,660 gal. rainwater harvesting system: 35,990 gal.

### **Existing Conditions and Issues:**

There are two disconnected downspouts on the northeast side of the building that flow directly onto the grass and sidewalk. The parking lot runoff appears to travel towards the sidewalk and building. The driveway the fire trucks use has a disconnected downspout that flows directly on it and into the street, which contributes to stormwater runoff volumes and nonpoint source pollution to local waterways. This may be the cause of the erosion and wear of the pavement.

#### **Proposed Solution(s):**

The two disconnected downspouts can be directed into a new bioretention system that could be installed in the turf grass area near the building to capture, treat, and allow infiltration of stormwater. The disconnected downspout near the garage can be allowed to flow into a cistern. The harvested water can be used to wash the fire trucks.

#### **Anticipated Benefits:**

Since the bioretention system would be designed to capture, treat, and infiltrate the entire 2-year design storm (3.4 inches of rain over 24 hours), the system is estimated to achieve a 95% pollutant load reduction for TN, TP, and TSS. A bioretention system would also provide ancillary benefits, such as enhanced wildlife and aesthetic appeal to the local residents of Tinton Falls. This may also be used as a demonstration project for Tinton Fall's Public Works staff to launch educational programming. A cistern can harvest stormwater which can be used for watering plants, or other purposes which cut back on use of potable water for nondrinking purposes. Since the rainwater harvesting system would be designed to capture the first 1.25 inches of rain, it would reduce the pollutant loading by 90% during the periods it is operational (i.e., it would not be used in the winter when there is chance of freezing).

#### **Possible Funding Sources:**

mitigation funds from local developers NJDEP grant programs Borough of Tinton Falls Local social and community groups

### Wayside Fire Company, Station 36-2 Green Infrastructure Information Sheet

### **Partners/Stakeholders:**

Borough of Tinton Falls local community groups residents Rutgers Cooperative Extension

### **Estimated Cost:**

A rain garden to capture the rooftop runoff would need to be approximately 400 square feet. At \$5 per square foot, the estimated cost of the rain garden is \$2,000. The cistern would be 2,270 gallons and cost approximately \$4,540 to purchase and install. The total cost of these projects would be approximately \$6,540.