## First Street Community Garden Green Infrastructure Information Sheet

Location:	Site Use:
237-239 1 <sup>st</sup> Street Newark, NJ 07107	Community
	Watershed Name:
	Lower Passaic River
Ward:	Targeted Pollutants:
Central	total nitrogen (TN), total phosphorus (TP), and total suspended solids (TSS) in surface runoff
Cucon Infracturatura Decarintian	Estimated Stammwaton Continued and
Green Infrastructure Description: Rain garden	Estimated Stormwater Captured and Treated Per Year:
Tree plantings	Rain garden:~39,083 gallons
Curb cuts	

**Implementation Date:** 6/3/15

Green Infrastructure System: one (1) 500 sq. ft. rain garden

**Drainage Area:** ~ 1500 sq. ft. (roadway)

## **Funding Sources:**

NJ Department of Environmental Protection 319 (h) Grant

## Partners/Stakeholders:

Rutgers Cooperative Extension Water Resources Program

Greater Newark Conservancy

NJ Department of Environmental Protection

# Appendix A:

Project Completed – Photograph of green infrastructure practice

#### **Appendix B:**

Proposed Concept Plan

# 237-239 1<sup>st</sup> Street, Newark, NJ Community Garden

Appendix A:

Completed Project Photograph

6/3/15

# Project Completed June 3, 2015



# First Street Community Garden Green Infrastructure Information Sheet

# 237-239 1<sup>st</sup> Street, Newark, NJ Community Garden

Appendix B:

**Proposed Concept Plan** 













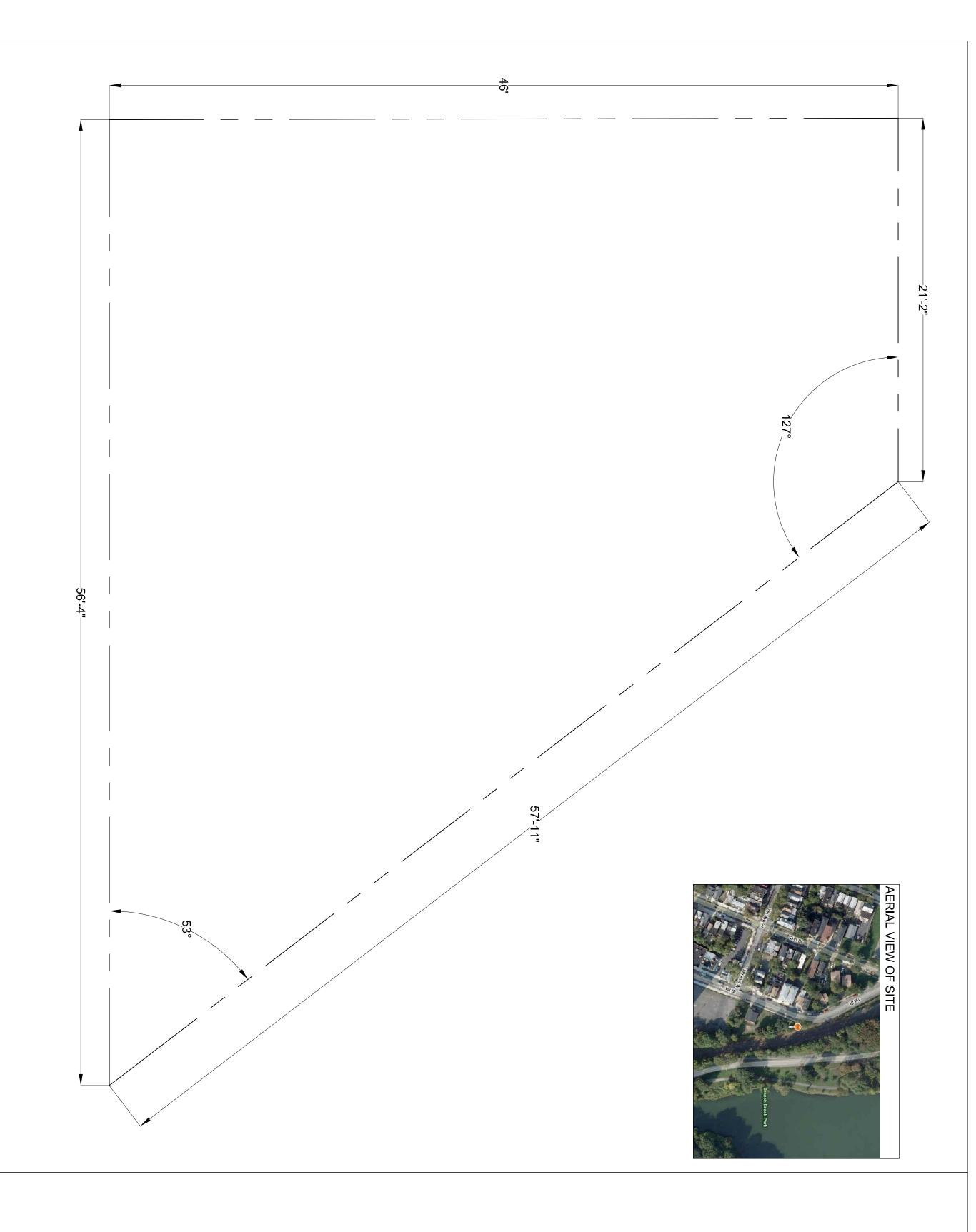
SITE

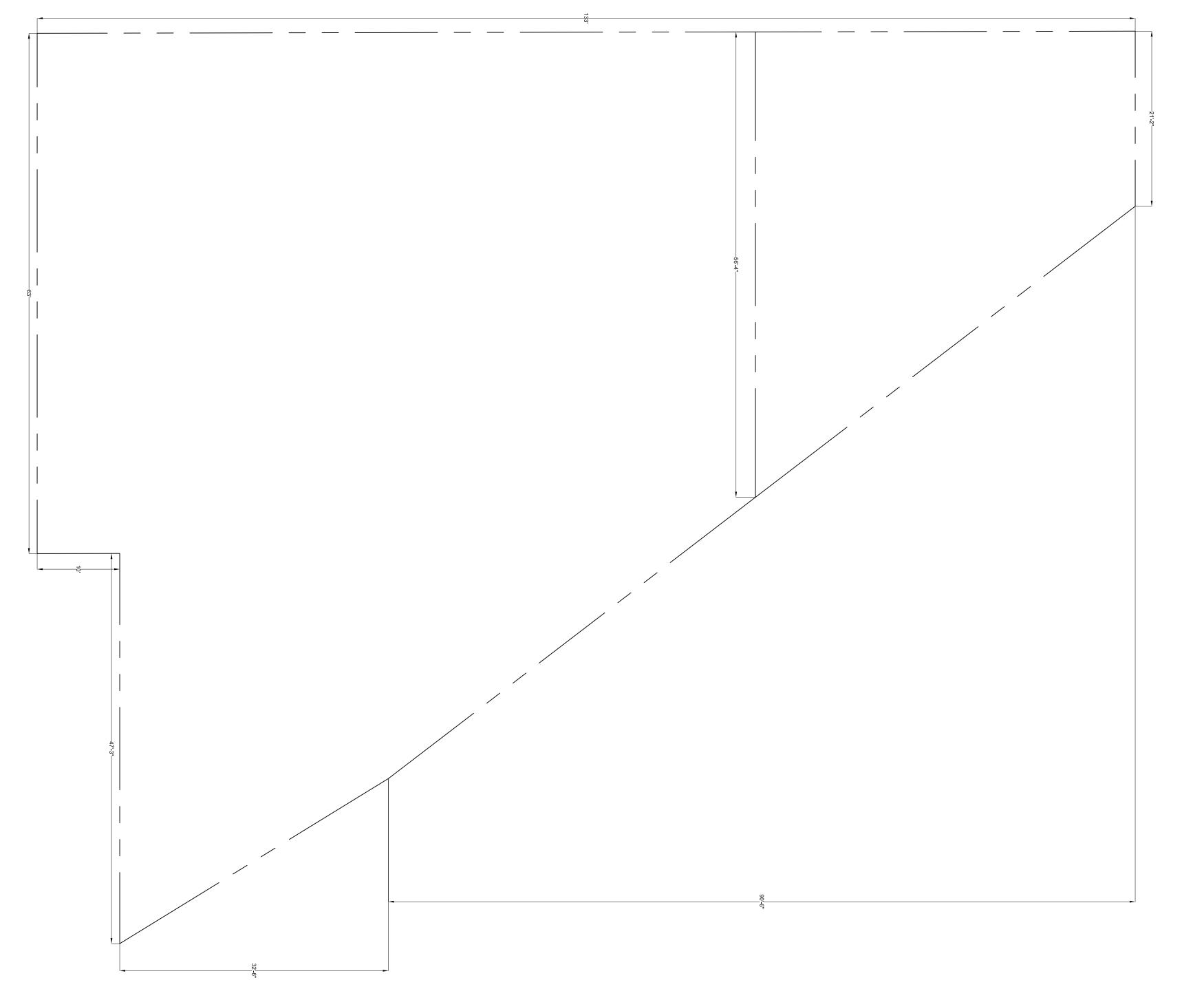
**PHOTOS** 

Lot Area: 1784 SF

Design Features:

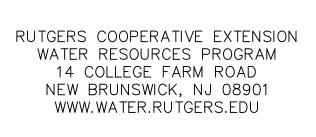
Notes:
- next to Newark Preschool Council Academy
- curb cuts
- connect large inlet from school parking lot to site upper pond, lower pondconnect to inlet at corner of site





RUTGERS New Jersey Agricultural Experiment Station







**ENVIRONMENTAL JUSTICE FOR THE CITY OF NEWARK** Stormwater Education and Best Management Practices (BMPs) 319(h) GRANT

CHRISTOPHER C. OBROPTA, Ph.D., P.E. PROFESSIONAL ENGINEER - NJ LICENSE # 37532

DESIGNED Caitrin Higgins Hae-An Chyun CHECKED APPROVED
Jillian Thompson DATE JUNE 22, 2010