



Impervious Cover Assessment for Wayne Township, Passaic County, New Jersey

Prepared for Wayne Township by the Rutgers Cooperative Extension Water Resources Program

February 19, 2024

ACKNOWLEDGEMENTS:

This document has been prepared by the Rutgers Cooperative Extension Water Resources Program, with funding from Wayne Township and the New Jersey Agricultural Experiment Station, to highlight green infrastructure opportunities within Wayne Township. We would like to thank the New Jersey Agricultural Experiment Station and Wayne Township for their input and support in creating this document.







Table of Contents

Introduction	
Wayne Township Impervious Cover Analysis	4
Elimination of Impervious Surfaces	
Pervious Pavement	14
Impervious Cover Disconnection Practices	14
Examples of Opportunities in Wayne Township	17
Conclusions	17
References	18
Appendix A: Proposed Green Infrastructure Concepts	

Introduction

Pervious and impervious are terms that are used to describe the ability or inability of water to flow through a surface. When rainfall hits a surface, it can soak into the surface or flow off the surface. Pervious surfaces are those which allow stormwater to readily soak into the soil and recharge groundwater. When rainfall drains from a surface, it is called "stormwater" runoff (Figure 1). An impervious surface can be any material that has been placed over soil that prevents water from soaking into the ground. Impervious surfaces include paved roadways, parking lots, sidewalks, and rooftops. As impervious areas increase, so does the volume of stormwater runoff.



Figure 1: Stormwater draining from a parking lot

New Jersey has many problems due to stormwater runoff, including:

- <u>Pollution</u>: According to the United States Environmental Protection Agency (USEPA, 2013), over 90% of the assessed waters in New Jersey are impaired, with urban-related stormwater runoff listed as the most probable source of impairment. As stormwater flows over the ground, it picks up pollutants including animal waste, excess fertilizers, pesticides, and other toxic substances. These pollutants are then carried with the flow of the runoff to nearby waterways.
- <u>Flooding</u>: Over the past decade, the state has seen an increase in flooding. Communities around New Jersey have been affected by these floods. The amount of damage caused has also increased greatly with this trend, costing billions of dollars over this time span. According to First Street Foundation (2021), for properties in New Jersey currently at risk

- of financial loss from flooding, the average expected annual loss per property is projected to be \$4,412 in 2021 and will grow to \$6,755 for these same properties in 2051.
- <u>Erosion</u>: Increased stormwater runoff causes an increase in the velocity of flows in our waterways. The increased velocity after storm events erodes stream banks and shorelines, degrading water quality. This erosion can damage local roads and bridges and cause harm to wildlife through the destruction of habitat.

The primary cause of the pollution, flooding, and erosion problems is the quantity of impervious surfaces draining directly to local waterways. New Jersey is one of the most developed states in the country. Currently, the state has the highest percent of impervious cover in the country at 12.1% of its total area (Nowak & Greenfield, 2012). Many of these impervious surfaces are directly connected to local waterways (i.e., every drop of rain that lands on these impervious surfaces ends up in a local river, lake, or bay without any chance of being treated or soaking into the ground). To repair our waterways, reduce flooding, and stop erosion, stormwater runoff from impervious surfaces has to be better managed. Surfaces need to be disconnected with green infrastructure to prevent stormwater runoff from flowing directly into New Jersey's waterways. Disconnection redirects runoff from paving and rooftops to pervious areas in the landscape.

Green infrastructure is an approach to stormwater management that is cost-effective, sustainable, and environmentally friendly. Green infrastructure projects capture, filter, absorb, and reuse stormwater to maintain or mimic natural systems and to treat runoff as a resource. As a general principle, green infrastructure practices use soil and vegetation to recycle stormwater runoff through infiltration and evapotranspiration. When used as components of a stormwater management system, green infrastructure practices such as bioretention, green roofs, porous pavement, rain gardens, and vegetated swales can produce a variety of environmental benefits. In addition to effectively retaining and infiltrating rainfall, these technologies can simultaneously help filter air pollutants, reduce energy demands, mitigate urban heat islands, and sequester carbon while also providing communities with aesthetic and natural resource benefits (USEPA, 2015).

The first step to reducing the impacts from impervious surfaces is to conduct an impervious cover assessment (ICA). This assessment can be completed on different scales: individual lot, municipality, or watershed. Once impervious surfaces have been identified, there are three steps to better manage these surfaces.

- 1. *Eliminate surfaces that are not necessary.* For example, a paved courtyard at a public school could be converted to a grassed area.
- 2. Reduce or convert impervious surfaces. There may be surfaces that are required to be hardened, such as roadways or parking lots, but could be made smaller while maintaining functionality. A parking lot that has two-way car ways could be converted to one-way car ways. Permeable paving materials such as porous asphalt, pervious concrete, or permeable paving stones can be substituted for impermeable paving materials (Figure 2).
- 3. *Disconnect impervious surfaces from flowing directly to local waterways.* Disconnection involves incorporating green infrastructure strategies between impervious surfaces and local waterways. The stormwater runoff can be captured, treated, and slowed down, which can significantly reduce pollutant loading and erosion.



Figure 2: Rapid infiltration of water through porous pavement is demonstrated at the USEPA Edison New Jersey test site

Wayne Township Impervious Cover Analysis

Wayne Township is located in Passaic County, New Jersey and covers approximately 25.2 square miles. Figures 3 and 4 illustrate that Wayne Township is dominated by urban land uses. A total of 63.6% of the municipality's land use is classified as urban. Of the urban land in Wayne Township, medium density residential is the dominant land use (Figure 5).

According to Schueler (1994), Arnold and Gibbons (1996), and May et al. (1997), there is a significant link between impervious cover and stream ecosystem impairment. Impervious cover is directly linked to the quality of lakes, reservoirs, estuaries, and aquifers (Caraco et al., 1998), and the amount of impervious cover in a watershed can be used to project the current and future quality of streams.

Urbanizing streams can be classified into three categories (Schueler, 1994 and 2004):

- Sensitive Sensitive streams typically have a watershed impervious surface cover from 0-10%.
- Impacted Impacted streams have a watershed impervious cover ranging from 11-25% and typically show clear signs of degradation from urbanization.
- Non-supporting Non-supporting streams have a watershed impervious cover of greater than 25%; at this high level of impervious cover, streams are simply conduits for stormwater flow and no longer support a diverse stream community.

Schueler et al. (2009) reformulated the impervious cover model, and this new analysis determined that stream degradation was first detected between 2% to 15% impervious cover. The updated impervious cover model recognizes the wide variability of stream degradation at impervious cover below 10%. The updated model also moves away from having a fixed line between stream quality classifications. For example, 5 to 10% impervious cover is included for the transition from sensitive to impacted, 20 to 25% impervious cover for the transition from impacted to non-supporting, and 60 to 70% impervious cover for the transition from non-supporting to urban drainage.

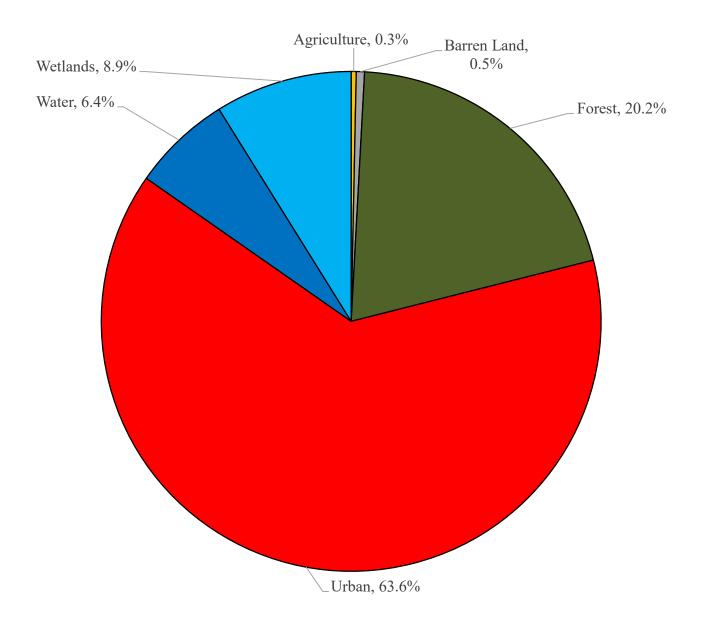


Figure 3: Pie chart illustrating land use in Wayne Township

Land Use Types for Wayne Township Wanaque Borough Oakland Bloomingdale Borough Borough Pompton Franklin Lakes Lakes Butler Borough Wyckoff Township Borough Borough Borough Riverdale Borough Kinnelon Borough North Pequannock Haledon Township Borough Hawthorne Borough Haledon Borough Pack Borough Lincoln Park Montville Borough Township Paterson City Totowa Borough Woodland Fairfield Park Borough Township Esri, NASA, NGA, USGS, FEMA, New Jersey Office of GIS, Esri-Garmin, SafeGraph, GeoTechnologies, Inc. METI/NASA, USGS, NPS, USDA Clifton City Little Falls Township Borough Township 2 Miles

Figure 4: Map illustrating land use in Wayne Township

Agriculture Barren Land Forest Urban Water Wetlands

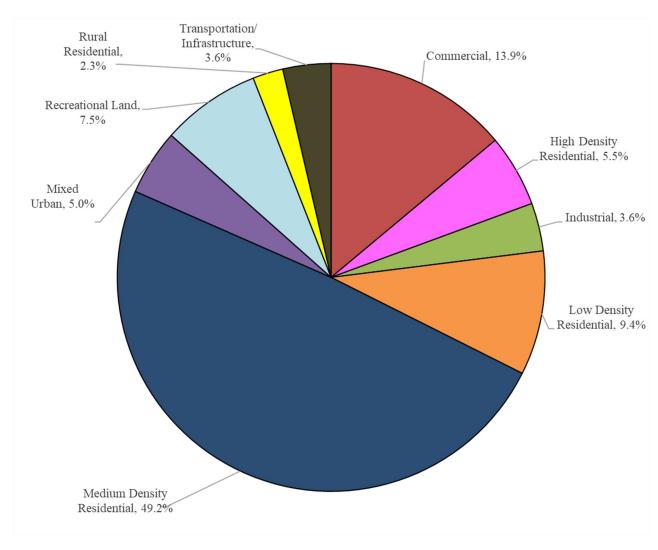


Figure 5: Pie chart illustrating the various types of urban land use in Wayne Township

The New Jersey Department of Environmental Protection's (NJDEP) 2015 land use/land cover geographical information system (GIS) data layer categorizes Wayne Township into many unique land use areas. These impervious cover values were used to estimate the impervious coverage for Wayne Township. Based upon the 2015 NJDEP land use/land cover data, approximately 42.0% of Wayne Township has impervious cover. This level of impervious cover suggests that the streams in Wayne Township are likely non-supporting waterways.

Water resources are typically managed on a watershed/subwatershed basis; therefore, an impervious cover analysis was performed for each subwatershed within Wayne Township (Table 1 and Figure 6). On a subwatershed basis, impervious cover ranges from 1.2% in the Crystal Lake/Pond Brook subwatershed to 60.6% in the Lower Passaic River subwatershed. Evaluating impervious cover on a subwatershed basis allows the municipality to focus impervious cover reduction or disconnection efforts in the subwatersheds where frequent flooding occurs.

In developed landscapes, stormwater runoff from parking lots, driveways, sidewalks, and rooftops flows to drainage pipes that feed the sewer system. The cumulative effect of these impervious surfaces and thousands of connected downspouts reduces the amount of water that can infiltrate into soils and greatly increases the volume and rate of runoff that flows to waterways. Stormwater runoff volumes (specific to Wayne Township, Passaic County) associated with impervious surfaces were calculated for the following storms: the New Jersey water quality design storm of 1.25 inches of rain over two hours, an annual rainfall of 48.6 inches, the 2-year design storm (3.47) inches of rain over 24 hours), the 10-year design storm (5.33 inches of rain over 24 hours), and the 100-year design storm (9.05 inches of rain over 24 hours). These runoff volumes are summarized in Table 2. It is also important to consider future precipitations events, as climate change increases the intensity of precipitation during storms. The stormwater runoff volumes considering the future climate change precipitation projections according to NJDEP adjustment factors (2023) were also calculated for the following storms in the year 2100: the 2-year design storm (4.20 inches of rain over 24 hours), the 10-year design storm (6.64 inches of rain over 24 hours), and the 100-year design storm (12.93 inches of rain over 24 hours). These future projected runoff volumes for Wayne Township are summarized in Table 3.

Table 1: Impervious cover analysis by subwatershed for Wayne Township

Subwatershed	Total A	Area	Land Use Ar		Water Area		Impervious Cover		over
	(ac)	(mi ²)	(ac)	(mi ²)	(ac)	(mi ²)	(ac)	(mi ²)	(%)
Crystal Lake/Pond Brook	163	0.3	163	0.3	0	0.0	2	0.0	1.2%
Lower Passaic River	720	1.1	663	1.0	57	0.1	402	0.6	60.6%
Molly Ann Brook	450	0.7	448	0.7	2	< 0.0	79	0.1	17.5%
Pompton River	4,693	7.3	4,498	7.0	196	0.3	2,539	4.0	56.4%
Preakness Brook / Naachtpunkt Brook	6,656	10.4	6,553	10.2	103	0.2	2,598	4.1	39.6%
Ramapo River	3,426	5.4	2,747	4.3	678	1.1	715	1.1	26.0%
Total	16,108	25.2	15,072	23.6	1,036	1.6186	6,334	9.9	42.0%

Subwatersheds of Wayne Township Wanaque Oakland Bloomingdale Borough Borough Pompton Franklin Lakes Butler Borough Lakes Wyckoff Borough Borough Township Borough Riverdale Borough North Pequannock Haledon Township Borough Hawthorne Borough Borough Wayne Township Haledon Borough Park Boroligh Lincoln Park Montville Borough Township Paterson City Totowa Borough Fairfield Woodland Township Park Borough Clifton City Esri, NASA, NGA, USGS, New Jersey Office of GIS, Esri, HERE, SafeGraph, GeoTechnologies, Inc, METI/NASA, USGS, EPA, NGALIANAL edar Grove Little Falls Borough Township Township 3 Miles ☐ Crystal Lake/Pond Brook ☐ Molly Ann Brook ☐ Preakness Brook / Naachtpunkt Brook ☐ Lower Passaic River Subwatershed ☐ Pompton River ☐ Ramapo River

Figure 6: Map of the subwatersheds in Wayne Township

Table 2: Current stormwater runoff volumes from impervious surfaces by subwatershed in Wayne Township

Subwatershed	Total Runoff Volume for the 1.25" NJ Water Quality Storm (MGal)	Total Runoff Volume for the Annual Rainfall of 48.6" (MGal)	Total Runoff Volume for the 2-Year Design Storm (3.47") (MGal)	Total Runoff Volume for the 10-Year Design Storm (5.33") (MGal)	Total Runoff Volume for the 100- Year Design Storm (9.05") (MGal)
Crystal Lake/Pond Brook	0.1	2.5	0.2	0.3	0.5
Lower Passaic River	13.6	530.3	37.9	58.2	98.7
Molly Ann Brook	2.7	103.6	7.4	11.4	19.3
Pompton River	86.2	3,350.2	239.2	367.4	623.8
Preakness Brook / Naachtpunkt Brook	88.2	3,428.1	244.8	376.0	638.4
Ramapo River	24.3	944.2	67.4	103.5	175.8
Total	215.0	8,358.8	596.8	916.7	1,556.5

Table 3: Future stormwater runoff volumes from impervious surfaces by subwatershed in Wayne Township for climate change rainfall in 2100

Subwatershed	Total Runoff Volume for the 2-Year Design Storm (4.20") (MGal)	Total Runoff Volume for the 10-Year Design Storm (6.64") (MGal)	Total Runoff Volume for the 100-Year Design Storm (12.93") (MGal)
Crystal Lake/Pond Brook	0.2	0.3	0.7
Lower Passaic River	45.8	72.4	141.1
Molly Ann Brook	9.0	14.2	27.6
Pompton River	289.5	457.7	891.3
Preakness Brook / Naachtpunkt Brook	296.3	468.4	912.0
Ramapo River	81.6	129.0	251.2
Total	722.4	1,142.0	2,223.9

A substantial amount of rainwater drains from impervious surfaces in Wayne Township. For example, if the stormwater runoff from one New Jersey water quality storm (1.25 inches of rain over two hours) in the Preakness Brook / Naachtpunkt Brook subwatershed was harvested and purified, it could supply water to 805 homes for one year¹.

The next step is to set a reduction goal for impervious area in each subwatershed. A 10% reduction would be a reasonably achievable reduction for these subwatersheds in Wayne Township. While it may be difficult to eliminate paved areas or replace paved areas with permeable pavement, it is relatively easy to identify impervious surfaces that can be disconnected using green infrastructure practices. The RCE Water Resources Program recommends that all green infrastructure practices that are installed to disconnect impervious surfaces should be designed for the 2-year design storm (3.47 inches of rain over 24 hours). Although this results in management practices that are slightly over-designed by NJDEP standards for water quality, which require systems to be designed for the New Jersey water quality storm (1.25 inches of rain over two hours), these systems will be able to handle the projected increase in storm intensities that are expected to occur due to climate change. By designing green infrastructure management practices for the 2-year design storm, management of 95% of the annual rainfall volume can be achieved (Table 4).

As previously mentioned, once impervious surfaces have been identified, the next steps for managing impervious surfaces are to 1) eliminate surfaces that are not necessary, 2) reduce or convert impervious surfaces to pervious surfaces, and 3) disconnect impervious surfaces from flowing directly to local waterways.

Elimination of Impervious Surfaces

One method to reduce impervious cover is to "depave." Depaving is the act of removing paved impervious surfaces and replacing them with pervious soil and vegetation that will allow for the infiltration of rainwater. Depaving leads to the re-creation of natural space that will help reduce flooding, increase wildlife habitat, and positively enhance water quality while providing aesthetic value to the community. Because many depaving projects can be completed at the neighborhood scale, opportunities for community engagement and education will become available.

12

-

¹ Assuming 300 gallons per day per home

Table 4: Impervious cover reductions by subwatershed in Wayne Township


Subwatershed	Recommended Impervious Area Reduction (10%) (ac)	Annual Runoff Volume Reduction ² (Mgal)
Crystal Lake/Pond Brook	0.2	0.2
Lower Passaic River	40.2	50.4
Molly Ann Brook	7.9	9.8
Pompton River	253.9	318.3
Preakness Brook / Naachtpunkt Brook	259.8	325.7
Ramapo River	71.5	89.7
Total	633.4	794.1

 $^{2} \ Annual \ Runoff \ Volume \ Reduction = \\ Acres \ of \ IC \ x \ 43,560 \ ft^{2}/ac \ x \ 48.6 \ in \ x \ (1 \ ft/12 \ in)x \ 0.95 \ x \ (7.48 \ gal/ft^{3}) \ x \ (1 \ MGal/1,000,000 \ gal)$ All BMPs should be designed to capture the first 3.47 inches of rain from each storm. This would allow the BMP to capture 95% of the annual rainfall of 48.6 inches.

Pervious Pavement

There are four different types of permeable pavement systems that are commonly being used throughout the country to reduce the environmental impacts from impervious surfaces. These surfaces include pervious concrete, porous asphalt, interlocking concrete pavers, and grid pavers.

"Permeable pavement is a stormwater drainage system that allows rainwater and runoff to move through the pavement's surface to a storage layer below, with the water eventually seeping into the underlying soil. Permeable pavement is beneficial to the environment because it can reduce stormwater volume, treat stormwater water quality, replenish the groundwater supply, and lower air temperatures on hot days (Rowe, 2012)."



Permeable surfaces: (A) pervious concrete, (B) porous asphalt, (C) interlocking concrete pavers, (D) grid pavers (Rowe, 2012)

Pervious concrete and porous asphalt are the most common of the permeable surfaces. They are similar to regular concrete and asphalt but without the fine materials. This composition allows water to quickly pass through the material into an underlying layered system of stone that contains the water, allowing it to infiltrate into the underlying uncompacted soil.

Impervious Cover Disconnection Practices

By redirecting runoff from paving and rooftops to pervious areas in the landscape, the amount of directly connected impervious area in a drainage area can be greatly reduced. There are many cost-effective ways to disconnect impervious surfaces from local waterways.

• <u>Simple Disconnection</u>: This is the easiest and least costly method to reduce stormwater runoff for smaller storm events. Instead of directing/diverting rooftop runoff to the street where it enters the catch basin and is piped to the river, the rooftop runoff is released onto a grassed area to allow the water to be filtered by the grass and soak into the ground. A

healthy lawn typically can absorb the first one to two inches of stormwater runoff from a rooftop. Simple disconnection also can be used to manage stormwater runoff from paved areas. Designing a parking lot or driveway to drain onto a grassed area, instead of the street, can dramatically reduce pollution and runoff volumes.

• Rain Gardens: Stormwater can be diverted into shallow landscaped depressed areas (i.e., rain gardens) where the vegetation filters the water, and it is allowed to soak into the ground. Rain gardens, also known as bioretention systems, come in all shapes, sizes, and scales and can be designed to disconnect a variety of impervious surfaces (Figure 7).



Figure 7: Rain garden outside the RCE of Gloucester County office which was designed to disconnect rooftop runoff from the local storm sewer system

• Rainwater Harvesting: Rainwater harvesting includes the use of rain barrels and cisterns (Figures 8a and 8b). These can be installed below downspouts to collect rooftop runoff. The collected water has a variety of uses including watering plants and washing cars, ultimately reducing the use of potable water for non-drinking purposes. Rain barrels and cisterns must be designed with an overflow valve to allow excess water to be diverted to a nearby pervious area.



Figure 8a: Rain barrel used to disconnect a downspout with the overflow going to a flower bed



Figure 8b: A 5,000 gallon cistern used to disconnect the rooftop of the Department of Public Works in Clark Township to harvest rainwater for nonprofit car wash events

Examples of Opportunities in Wayne Township

The last step in the ICA is to identify opportunities within the municipality for eliminating, reducing, or disconnecting directly connected impervious surfaces. To accomplish this task, an impervious cover reduction action plan (RAP) should be prepared. Aerial photographs are used to identify sites with impervious surfaces in the municipality suitable for potential inclusion in the action plan. After sites are identified, site visits are conducted to photo-document all opportunities and evaluate the feasibility of eliminating, reducing, or disconnecting directly connected impervious surfaces. A brief description of each site is prepared and focuses on the existing conditions and recommendations for treatment. After a number of sites have been selected for inclusion in the RAP, concept plans and detailed green infrastructure information sheets are prepared for a selection of representative sites.

For Wayne Township, three proposed green infrastructure concepts have been included in this ICA (Appendix A). Proposed solutions are described, and for each potential project site, specific aerial loading coefficients for commercial land use were used to determine annual runoff loads for total phosphorus (TP), total nitrogen (TN), and total suspended solids (TSS) from impervious surfaces. The percentage of impervious cover for each site was extracted from the 2015 NJDEP impervious cover layer. Runoff volumes were determined for the water quality design storm (1.25 inches of rain over two hours) and for the annual rainfall total of 48.6 inches for Passaic County.

Conclusions

Wayne Township can reduce flooding and improve its waterways by better managing stormwater runoff from impervious surfaces. This impervious cover assessment is the first step toward better managing stormwater runoff. The next step is to develop an impervious cover reduction action plan to eliminate, reduce, or disconnect impervious surfaces where possible and practical. Many of the highly effective disconnection practices are inexpensive. The entire community can be engaged in implementing these disconnection practices.

References

Arnold, Jr., C.L. and C.J. Gibbons. 1996. Impervious Surface Coverage The Emergence of a Key Environmental Indicator. *Journal of the American Planning Association* 62(2): 243-258.

Caraco, D., R. Claytor, P. Hinkle, H. Kwon, T. Schueler, C. Swann, S. Vysotsky, and J. Zielinski. 1998. Rapid Watershed Planning Handbook. A Comprehensive Guide for Managing Urbanizing Watersheds. Prepared by Center For Watershed Protection, Ellicott City, MD. Prepared for U.S. Environmental Protection Agency, Office of Wetlands, Oceans and Watersheds and Region V. October 1998.

First Street Foundation. 2021. The Cost of Climate – America's Growing Flood Risk. https://assets.firststreet.org/uploads/2021/02/The_Cost_of_Climate_FSF20210219-1.pdf

May, C.W., R.R. Horner, J.R. Karr, B.W. Mar, and E.G. Welch. 1997. Effects of Urbanization on Small Streams in the Puget Sound Lowland Ecoregion. *Watershed Protection Techniques* 2(4): 483-493.

Nowak, D.J. and E.J. Greenfield. 2012. Trees and Impervious Cover in the United States. Landscape and Urban Planning 107 (2012): 21-30. http://www.nrs.fs.fed.us/pubs/jrnl/2012/nrs_2012_nowak_002.pdf

NJDEP. 2023. NJ Stormwater Best Management Practices Manual. Chapter 5: Stormwater Management Quantity and Quality Standards and Computations. https://dep.nj.gov/wp-content/uploads/stormwater/nj-swbmp-chapter-5-july-2023.pdf

Rowe, A. 2012. Green Infrastructure Practices: An Introduction to Permeable Pavement. Rutgers NJAES Cooperative Extension, FS1177, pp. 4. http://njaes.rutgers.edu/pubs/publication.asp?pid=FS1177

Schueler, T. 1994. The Importance of Imperviousness. *Watershed Protection Techniques* 1(3): 100-111.

Schueler, T.R. 2004. An integrated framework to restore small urban watersheds. Center for Watershed Protection, Ellicott City, MD.

Schuler, T.R., L. Fraley-McNeal, and K. Cappiella. 2009. Is Impervious Cover Still Important? Review of Recent Research. *Journal of Hydrologic Engineering* 14 (4): 309-315.

United States Environmental Protection Agency (USEPA). 2013. Watershed Assessment, Tracking, and Environmental Results, New Jersey Water Quality Assessment Report. http://ofmpub.epa.gov/waters10/attains_state.control?p_state=NJ

United States Environmental Protection Agency (USEPA). 2015. Benefits of Green Infrastructure. http://www.epa.gov/greeninfrastructure/benefits-green-infrastructure

Appendix A

Proposed Green Infrastructure Concepts

Wayne Municipal Complex



Subwatershed: Preakness Brook /

Naachtpunkt Brook

Site Area: 707,623 sq. ft.

Address: 475 Valley Road

Wayne, NJ 07470

Block and Lot: Block 1216, Lot 2

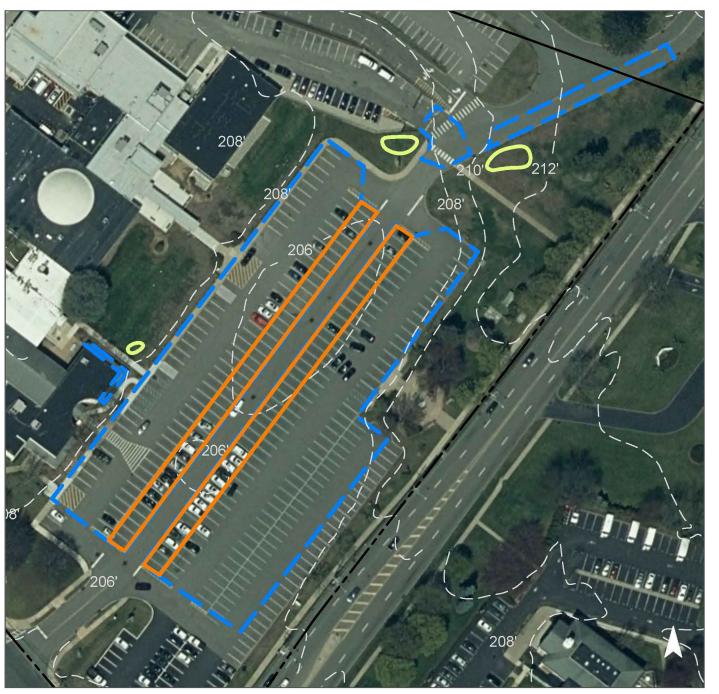


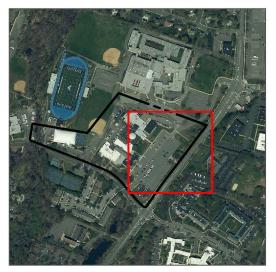


Parking spaces in the parking lot to the southeast of the building can be converted to pervious pavement to capture and infiltrate stormwater runoff from the parking lot. Two rain gardens can be installed in the turfgrass areas near the municipal complex front entrance sign on either side of the driveway to capture, treat, and infiltrate stormwater runoff from the pavement. A third rain garden can be installed in the turfgrass area to the northeast of the library entrance to manage stormwater runoff from a portion of the library's roof.

Impervio	ous Cover Existing Loads from Impervious Cover (lbs/yr)		Runoff Volume from Impervious Cover (Mgal)			
%	sq. ft.	TP	TN	TSS	For the 1.25" Water Quality Storm	For an Annual Rainfall of 48.6"
67	476,407	23.0	240.6	2,187.4	0.371	14.43

GREEN INFRASTRUCTURE RECOMMENDATIONS





Wayne Municipal Complex

- bioretention system
- pervious pavement
- captured drainage area
- **[]** property line
- 2020 Aerial: NJOIT, OGIS

LAFAYETTE ELEMENTARY SCHOOL



Subwatershed: Preakness Brook /

Naachtpunkt Brook

Site Area: 638,129 sq. ft.

Address: 100 Laauwe Avenue

Wayne, NJ 07470

Block and Lot: Block 1801; 1904,

Lot 23.02, 81

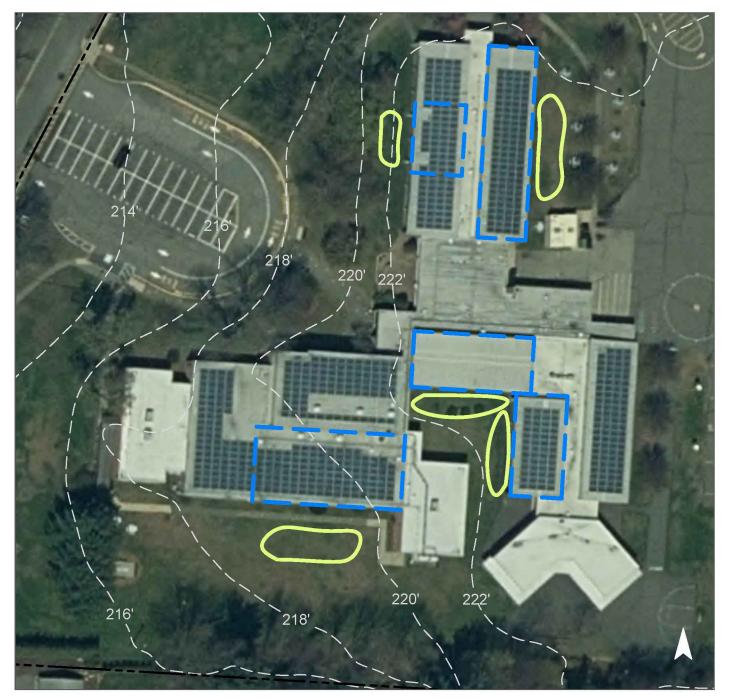




Rain gardens can be installed in the turfgrass areas at several locations around the building by redirecting downspouts into them to capture, treat, and infiltrate stormwater runoff from the roof.

Impervio	Impervious Cover		sting Loads f		Runoff Volume from Impervious Cover (Mgal)		
%	sq. ft.	TP	TN	TSS	For the 1.25" Water Quality Storm	For an Annual Rainfall of 48.6"	
21	134,228	6.5	67.8	616.3	0.105	4.07	

GREEN INFRASTRUCTURE RECOMMENDATIONS





Lafayette Elementary School

- bioretention system
- captured drainage area
- property line
 - 2020 Aerial: NJOIT, OGIS

THE WAYNE MUSEUM



Subwatershed: Ramapo River

Site Area: 149,178 sq. ft.

Address: 533 Berdan Avenue

Wayne, NJ 07470

Block and Lot: Block 3703, Lot 25, 26





Rain gardens can be installed in the turfgrass areas in the front of the building near the entrance and the turfgrass island between the parking lots to capture, treat, and infiltrate stormwater runoff from the roof and pavement, respectively.

Impervio	Impervious Cover		sting Loads f vious Cover		Runoff Volume from Impervious Cover (Mgal)		
%	sq. ft.	TP	TN	TSS	For the 1.25" Water Quality Storm	For an Annual Rainfall of 48.6"	
15	23,101	1.1	11.7	106.1	0.018	0.70	

GREEN INFRASTRUCTURE RECOMMENDATIONS





The Wayne Museum

- bioretention system
- captured drainage area
- property line
- 2020 Aerial: NJOIT, OGIS